1

Origin of Post-Paleozoic Magmatism in Eastern Paraguay

Piero Comin-Chiaramonti¹, Andrea Marzoli^{2*}, Celso de Barros Gomes³, Anderson Milan³, Claudio Riccomini³, Victor Fernandez Velásquez⁴, Marta M.S. Mantovani⁵, Paul Renne⁶, Colombo Celso Gaeta Tassinari³ and Paulo Marcos Vasconcelos⁷

Dipartimento di Scienze della Terra dell'Università di Trieste. Via Weiss 8. I-34127 Trieste, Italia.

³ Instituto de Geociências, USP, Rua do Lago 562, CEP 05508-080, São Paulo-Brazil.

The ages of the magmatic rocks are crucial for the understanding of the geodynamic relationships among different magmatic events. Between the compressional Andean and extensional Atlantic systems, Paraguay was the site of six main taphrogenic events since the end of Paleozoic times. Other than the Paraná flood tholeiites (133-134 Ma; Early Cretaceous, Hauterivian), new high-precision $^{40}Ar/^{39}Ar$ ages show that other alkaline magmatism of various types occurred, namely sodic at 241.5 ± 1.3 Ma (Middle Triassic, Anisian), 118.3 ± 1.6 Ma (late Early Cretaceous, Aptian) and 58.7 ± 2.4 Ma (Paleocene), and potassic at 138.9 ± 0.7 (Early Cretaceous, Venginian) and 126.4 ± 0.4 Ma (Early Cretaceous, Barremian). The main geochemical characteristics of the sodic alkaline rock-types are systematic characterization by Nb-Ta positive anomalies and by Sr-Nd isotopes trending to the bulk Earth or the depleted mantle components, contrasting with the potassic rocks and tholeitic basalts that show negative Nb-Ta anomalies and Sr-Nd isotopes trending to the enriched mantle components. The Pb isotope vs Sr-Nd systematics confirm the distinction between the potassic rocks enriched in "high radiogenic" Sr and low in "less radiogenic" Nd-Pb and the sodic rocks ranging from depleted components to bulk Earth, and transitional to the Paraná flood tholeiites. The occurrence of alkaline, both sodic and potassic (and carbonatititic) and tholeiltic magmatism in the whole Paraná-Angola-Etendeka system, and even in the Andean system, implies appropriate lithospheric sources to generate the various types of magmatic rocks. Therefore, any hypothesis of an asthenospheric plume origin is not compelling other than as a thermal perturbation and/or a decompressional environment, and possible mantle sources driven by Precambrian melts

²Dipartimento di Mineralogia e Petrologia. Padova University. Corso Garibaldi, 37. I-35137, Padova. *Corresponding author; e-mail: andrea.marzoli@unipd.it

⁴ Escola de Artes, Ciências e Humanidades, Universidade de São Paulo, Rua Arlindo Bettio, 03828-000 São Paulo, Brazil.

⁵ Instituto de Astronomia, Geofísica e Ciências Atmósferica, USP, Rua do Matão 1226, CEP 05508-900, São Paulo-Brasil.

⁶Dept. Earth and Planetary Science, 307 McCone Hall, University of California Berkeley, California, 94720-4767, U.S.A; and Berkeley Geochronology Center, California, 94709, U.S.A. University of Queensland, Department of Earth Sciences, Brisbane, Old, 4072 Australia.

which contaminated and veined the lithosphere. A decompressional environment is inferred as a possible mechanism driven by differential rotation of different subplates in the South America-South Africa plates.

INTRODUCTION

Eastern Paraguay lies in an intercratonic region which includes the westernmost side of the Paraná-Angola-Edendeka system (PAE). It is bounded by an anticlinal structure established since the Early Paleozoic, the Asunción Arch, separating the Paraná Basin in the east from the Gran Chaco Basin in the west (Almeida, 1983; Comin-Chiaramonti *et al.*, 1997). Notably, Paraguay is located in South America between the compressional Andean and extensional Atlantic systems (Fig. 1; cf. Gudmundsson & Samdridge, 1998). A Cretaceous rift system, developed in the Early Paleozoic mobile belt on the Pacific side of the continent, delimitates part of the Brazilian shield (cf. Lucassen *et al.*, 2002). However, at the latitude of Paraguay, the exact limit between Andean and Atlantic systems is unknown due to the presence of the Chaco-Pantanal Paleogene-Neogene basin. The basement rocks are mainly Precambrian to Early Paleozoic granitic intrusions and high- to low-grade metamorphic metasediments. These are considered to be the northernmost occurrence of the Rio de la Plata craton and the southernmost tip of the Amazon craton (Fulfaro,1996), in southern and northern Eastern Paraguay, respectively. Post-Paleozoic magmatism, both alkaline and tholeiitic, affected the region, following various pulses of western Gondwana evolution and break-up.

This study offers the first high precision ⁴⁰Ar/³⁹Ar ages for the ~ 200 Ma span of alkaline magmatism which intermittently occurred in Eastern Paraguay from Triassic to Paleogene times. The objective is to define age, duration and geodynamic significance of the magmatic events from this relatively little-known region. The new data represent new constraints relative on the main magmatic pulses, often in disagreement with older age data (K/Ar and Rb/Sr, mainly). A geochemical review and comparison with the other magmatic, both alkaline and tholeitic, occurrences in the whole PAE is also presented in order to present a complete picture of the evolution of western Gondwana before, during and after its break-up.

SIX MAGMATIC EVENTS IN EASTERN PARAGUAY

Lying the westernmost side of the Paraná-Angola-Etendeka system, Eastern Paraguay represents a magmatic province in and around the Paraná basin where six main magmatic events occurred in a relatively restricted area (i.e. less than 120,000 km²; Fig. 2) from the end of the Paleozoic to the Cenozoic. This is shown by geological evidence and by previous regional and geochronological studies as follows (cf. Comin-Chiaramonti & Gomes, 1996, 2005 and references therein):

- 1) Permo-Triassic sodic magmatism of the Alto Paraguay Province (255 -210 Ma; Gomes *et al.*, 1995 and references therein) is widespread on the southernmost side of the Amazon Craton (Fulfaro, 1995; Comin-Chiaramonti *et al.*, 2005a).
- 2) Potassic alkaline-carbonatitic complexes and dykes from North Eastern Paraguay, from the Rio Apa (~142 Ma, as inferred from Gibson *et al.*, 1995a) and Amambay areas (avg. 141 Ma; Sonoki & Garda, 1988; Eby & Mariano, 1992) predate the tholeitic flood basalts (Paraná, Serra Geral Formation, SGF).
- 3) The Paraná SGF flood tholeiites and dykes (133 ± 1 Ma according to Renne *et al.*, 1992, 1993, 1996; 137-127 Ma, according to Turner *et al.*, 1994 and Stewart *et al.*, 1996) are both represented by high-Ti and low-Ti basalts (cf. Bellieni *et al.*, 1986; Piccirillo & Melfi, 1988).
- 4) Potassic alkaline complexes and dykes (132-115 Ma; Bitschene, 1987; Comin-Chiaramonti & Gomes, 1995) with subordinate silico-carbonatite flows and dykes are widespread mainly in the Asunción-Sapucai-Villarrica graben (ASU, central potassic province; Comin-Chiaramonti *et al.*, 1997; 1999).
- 5) Sodic alkaline complexes, plugs and dykes (~120 Ma; Comin-Chiaramonti *et al.*, 1992), occur mainly at the Misiones Province (San Juan Bautista Region), southwestern Paraguay.
- 6) Paleogene sodic alkaline complexes, plugs and dykes (66-33 Ma; Bitschene, 1987; Comin-Chiaramonti *et al.*, 1991; Comin-Chiaramonti & Gomes, 1995) crop out on the western side of the Asunción-Sapucai-Villarrica graben.

The Permo-Triassic rocks form subcircular complexes following a N-S trend and are mainly formed by nepheline syenites and syenites and their effusive equivalents (Comin-Chiaramonti *et al.*, 2005a). Early Cretaceous alkaline magmatism, both pre-dating and post-dating the tholeiitic effusions, is moderately to strongly potassic, being represented by rock types spanning from alkali basalt to trachyte and from basanite to phonolite and their intrusive equivalents. They are often associated with carbonatitic rock types (Comin-Chiaramonti & Gomes, 1995; Comin-Chiaramonti *et al.*, 1997; 1999). Early Cretaceous tholeiites are mainly basalts and andesibasalts, both belonging to the high-Ti and the low-Ti suites (Bellieni *et al.*, 1986; Piccirillo & Melfi, 1988; Comin-Chiaramonti & Gomes, 1995; Peate *et al.*, 1999). The Cretaceous and Paleogene sodic rocks, including ankaratrites, nephelinite and phonolites, are both characterized by mantle xenoliths (spinel peridotite facies; Comin-Chiaramonti *et al.*, 1992; 2001 and references therein).

GEOLOGICAL-GEOPHYSICAL BACKGROUND

Seismic-tomography images show two high velocity features beneath Paraguay (P-waves; cf Fig. 1B), up to about 200 km and more than 450 km in depth, respectively. The latter are probably part of the subducting Nazca slab (Liu *et al.*, 2003). A low-velocity anomaly (Fig. 1B) in the upper mantle and the mantle transition zone (MTZ) was interpreted as a fossil plume by VanDecar *et al.* (1995). However, thinning of the MTZ has not been observed and Liu *et al.*

(2003) suggest that either this thermal anomaly does not extend into the MTZ, or, alternatively that the observed anomaly is not primarily thermal, but instead dominantly compositional in origin (e.g. "veined" mantle).

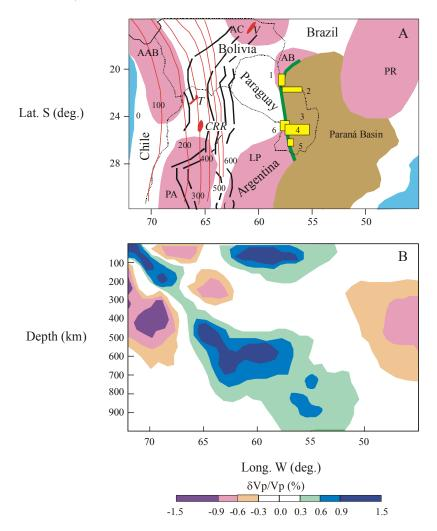


Fig. 1. A: Map of the study region showing contours (red lines) of the depth (km) of the subducting Nazca slab based on seismic data (Gudmundsson & Sambridge, 1998); heavy lines (black) outline the Cretaceous rift systems which roughly marks the limit between the Brazilian shield and the Paleozoic (Pacific) mobile belt (cf. Lucassen *et al.*, 2002); pink fields delineate inferred positions of major cratonic fragments below Phanerozoic cover (after Laux *et al.*, 2005): AAB, Arequipa-Antofalla; AC, Amazon Craton; AB, Apa Block; PR, Paranapanema; LP, Rio de la Plata; PA, Pampia.

1, Alto Paraguay sodic alkaline province; 2, Apa and Amabay potassic alkaline province; 3, Paraná Serra Geral flood tholeiites; 4, Asunción-Sapucai-Villarica potassic alkaline central province (ASU); 5, Misiones sodic alkaline province; 6, Asunción sodic alkaline province. For comparison: Velasco complexes (*V*, Bolivia, 139 Ma; Comin-Chiaramonti *et al.*, 2005b); Tusaquillas complexes (*T*, Argentina, 144-140 Ma; Cristiani *et al.*, 2005); alkaline rock types from the Andean Central rift (CRR, Argentina, 90 Ma; Lucassen *et al.*, 2002).

B: Seismic tomography image of Liu *et al.* (2003) along a profile at approximately 24° Lat. S. The low-velocity feature in the mantle to the East has been interpreted as a fossil mantle plume by VanDecar *et al.* (1995).

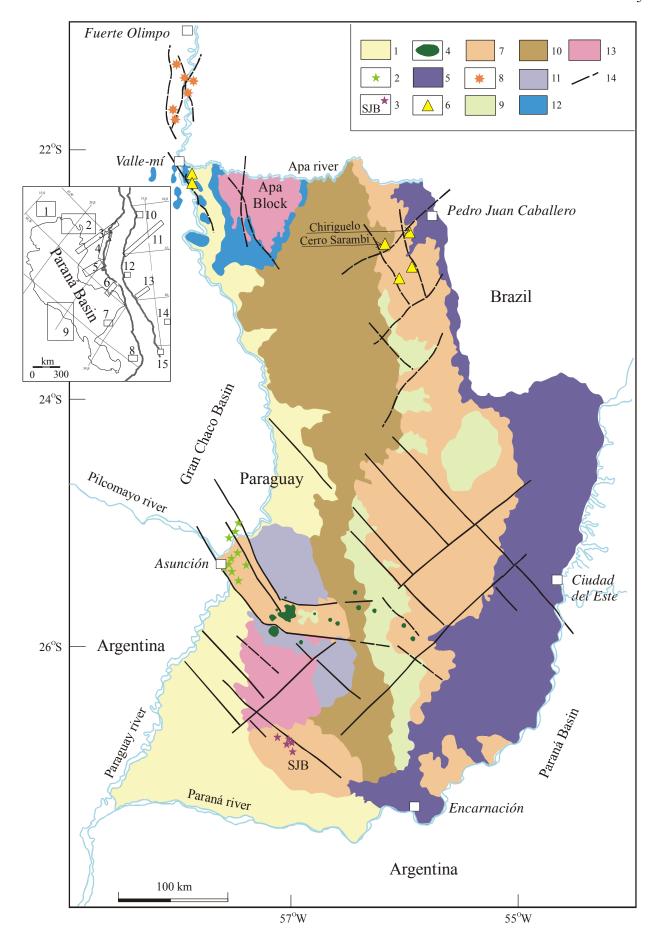


Fig. 2. Geological map of the Eastern Paraguay (after Comin-Chiaramonti & Gomes, 1995). 1: Neogene and Paleogene sedimentary cover (Gran Chaco; Argentina, Partim; Eastern Paraguay); 2: Paleogene sodic alkaline rocks; 3: Late Early Cretaceous sodic alkaline rocks (Misiones Province, San Juan Bautista, SJB); 4: Early Cretaceous potassic alkaline rocks (post-tholeiites; ASU: Asunción-Sapucai-Villarica graben); 5: Early Cretaceous tholeiites of the Paraná Basin; 6: Early Cretaceous potassic alkaline rocks (pre-tholeites); 7: Jurassic-Cretaceous sedimentary rocks (Misiones Formation); 8: Permo-Triassic alkaline rocks (Alto Paraguay Province); 9: Permian sedimentary rocks (Independencia Group); 10: Permo-Carboniferous sedimentary rocks (Coronel Oviedo Group); 11: Ordovician-Silurian sedimentary rocks (Caacupé and Itacurubí Groups); 12: Cambro-Ordovician platform carbonates (Itacupumí Group); 13: Archean and Neo-Proterozoic crystalline basement: highto low-grade metasedimentary rocks, metarhyolites and granitic intrusions; 14: faults, Arrows indicated the localities quoted in the text. **Inset**: Distribution of the main areas occupied by alkaline magmatism in the Paraná-Angola-Etendeca syste (cf. also Fig.8). (1) Iporá; (2) Alto Paranaíba; (3) Cabo Frio; (4) Serra do Mar; (5) Ponta Grossa; (6) Anitápolis and Lages; (7) Piratiní; (8) Valle Chico; (9) Paraguay; (10) Kwanza Basin, Angola; (11) Mocamedes Arch, Angola; (12) Virilundo, Angola; (13) Damara Belt, Namibia; (14) Blue Hills, Namibia; (15) Dicker Willem complex, Namibia.

In particular, Eastern Paraguay, at the westernmost side of the Paraná intercratonic basin (Figs. 1, 2), is bounded by the N-S Paraguay river lineament, separating the Paraná Basin (East) from the Gran Chaco Basin (West) (Almeida, 1983; Comin-Chiaramonti et al., 1997). The basement rocks are mainly Proterozoic to Early Paleozoic granitic intrusions, rhyolitic flows and high- to low-grade metasediments formed during the assembly of Gondwana and the Brasiliano orogenic cycles, corresponding to the Pan African cycle (Wiens, 1986; Kanzler, 1987; Velázquez et al., 1996; Comin-Chiaramonti et al., 2000, and references therein). According to Brito Neves et al., 1999, the basement of the South American platform displays the lithostructural and tectonic records of three major orogenic collages: the Middle Paleoproterozoic, or the Late Mesoproterozoic/Early Neoproterozoic Transamazonic, and the Late Neoproterozoic/Cambrian (the Brasiliano-Pan African collage).

During Early to Late Mesozoic times, Eastern Paraguay was subjected to NE-SW-trending crustal extension related to the break-up of western Gondwana and sea-floor spreading in the South Atlantic which started at ~125-127 Ma (Chron M4; Nürberg & Müller, 1991). In addition were the effects of relative motions and different angular velocities of various South America sub-blocks (Unternehr *et al.*, 1988; Comin-Chiaramonti *et al.*, 1995a, 1995b, 1996; Turner *et al.*, 1994; Prezzi & Alonso, 2002). The resulting tectonic pattern controlled the development of graben or half-graben structures in response to the NE-SW-directed extension which lasted until the Oligocene (Hegarty *et al.*, 1995; Comin-Chiaramonti & Gomes, 1995; Comin-Chiaramonti *et al.*, 1992, 1999; Riccomini *et al.*, 2001; Velázquez *et al.*, 2005).

The Alto Paraguay alkaline complexes predate the CAMP event ("Central Atlantic Magmatic Province"; cf. Iacumin *et al.*, 2003), and were emplaced along the Paraguay belt, a Cambrian suture between the southernmost tip of the Amazon plate and the Paraná block (Ussami *et al.*,

1999; Fisseha *et al.*, 2005). Alternatively, this suture may represent the eastern limit (marked by the Paraguay river) of the Pungoviscana trough, a large basin of Late Precambrian to Early Cambrian age on the Pacific edge of the Brazilian shield (Jezek *et al.*, 1985; Mantovani *et al.*, 2005).

Potassic magmatism from central-eastern Paraguay (and the Paraná flood tholeiites) is associated with the break-up of Gondwana and predates the separation of Africa and South America, while late sodic magmatism postdates the formation of the southern Atlantic Ocean (Comin-Chiaramonti & Gomes, 1995). Both potassic and sodic magmatic rocks were mainly emplaced along NW-SE trending rift structures in Eastern Paraguay, corresponding to a general NE-SW extensional event that started at least as early as Triassic times (Comin-Chiaramonti *et al.*, 1996, 1999). Similar alkaline magmatic events, i.e. at Early Cretaceous, Later Cretaceous and Paleogene time, are widespread everywhere in the Paraná-Angola-Etendeka system (Brazil, Angola and Namibia; Hawkesworth *et al.*, 1986; Peate *et al.*, 1999; Comin-Chiaramonti & Gomes, 1995; 2005).

EASTERN PARAGUAY: PREVIOUS RADIOISOTOPIC AGES

The ages of the magmatic events in Eastern Paraguay are poorly constrained by a large set of not very precise K/Ar, non-plateau Ar/Ar, Rb/Sr and fission-track data, both on minerals and whole-rocks (Table 1).

The Alto Paraguay rocks (sodic magmatism) and minerals (biotite, amphibole and alkali feldspars) have an age span of 255 to 210 Ma (i.e. Upper Permian, Lopingian, to Upper Triassic, Norian; time scale according to Gradstein *et al.*, 2004). On the whole, the large range of measured ages on amphiboles, alkali feldspars and whole-rock samples indicate that the K/Ar and Rb/Sr isotopic data are affected by complexities linked above all to sub-solidus reactions and exsolutions, hydrothermal alteration and weathering (cf. Velázquez *et al.*, 1992, 1996). The smallest analytical errors and age range (i.e. 248-242 Ma) is yielded by K/Ar and Ar/Ar (non-plateau) analyses of biotite separates (cf. Table 1).

The age of the potassic alkaline magmatism from Amambay and Rio Apa (cf. Fig. 1) is poorly documented by previous K/Ar data on biotite and whole rock and fission-track on titanite and apatite. The ages of basanites to trachytes span from 147 to 128 Ma, i.e. from Upper Jurassic to Early Cretaceous. We note that ages younger than 133 Ma (cf. Eby & Mariano, 1992) are not consistent with the field relationships (e.g. Chiriguelo alkaline-carbonatitic complex; cf. Censi *et al.*, 1989), which clearly show that the alkaline rocks and associated carbonatite predate the Paraná flow tholeites (main peak at ~133 Ma).

The field relationships relative to the potassic alkaline rocks from the Asunción-Sapucai graben (ASU of Comin-Chiaramonti *et al.*, 1997) in the central provinces show that they represent a post-tholeitic event. These rocks display a bimodal Early Cretaceous distribution

(Barremian to Aptian), with the older averaged age at 129 ± 4 Ma (intrusive and effusive variants and dykes; mineral K/Ar and Rb/Sr isochron ages, mainly) and the younger one represented only by potassic dykes at 119 ± 2 Ma (K/Ar whole-rock data).

The Misiones, SJB, sodic magmatism is very poorly documented from a geochronological point of view. The only available K/Ar age (whole rock, 120 Ma; cf. Comin-Chiaramonti *et al.*, 1992), is similar to the younger ASU potassic dykes.

Asunción sodic plugs, mainly at the north-western ASU, have an age span from 61 to 39 Ma (Paleocene to Eocene), with an average of 50 ± 8 Ma (K/Ar ages on whole rocks; Compte & Hasui, 1971; Bitschene, 1987; Comin-Chiaramonti, 1991). A few sodic plugs and dykes outcropping in the central ASU yield similar K/Ar ages ranging from 66 to 33 Ma. Despite the large interval of the measured ages, it is clear that ASU sodic magmatism represents the youngest magmatic event in Eastern Paraguay.

Analytical procedures

New ⁴⁰Ar/³⁹Ar analyses have been performed on 76 whole-rock samples and on mineral separates (alkali feldspar, plagioclase, amphibole and biotite) from the five main alkaline magmatic suites from Eastern Paraguay and Alto Paraguay at the Berkeley Geochronology Center (BGC, USA; 9 analyses) and at the Geochronological Research laboratory of the São Paulo University (USP, Brazil; 67 analyses). Sample preparation, irradiation and analyses followed methods and facilities described by Renne et al. (1996, 1998) and by Vasconcelos et al. (2002) for the argon-ion laser-heating system at the BGC and the USP, respectively. The mineral grains and rocks (16 - 25 mesh) were irradiated for 7 and 100 hours, along with Fish Canyon sanidine (FCs; 28.02 Ma, Renne et al., 1998) neutron flux standards, at the TRIGA (Oregon State University) and at IPEN (Instituto de Pesquisas Energéticas/CNEN IEA-R1-USP) nuclear reactors, respectively. At both laboratories, the analyzed materials were step-heated using a fully automated noble gas extraction and purification system and the Ar isotopic compositions were measured in static mode by a MAP-215-50 mass spectrometer. Isotopic run data were corrected for mass discrimination, radioactive decay and nucleogenic interferences. Plateau and miniplateau ages are hereafter defined by at least three successive concordant steps and by at least 70% and 50%, respectively, of the total released ³⁹Ar. Errors are reported at the 2σ level. The decay constants recommended by Steiger & Jäger (1977) were used.

A critical evaluation and selection of the obtained results is based on the observed apparent age and Ar isotopic ratios (³⁸Ar/³⁹Ar and ³⁷Ar/³⁹Ar) and on X-Ray diffractometry and electron microprobe analyses of the rocks and single mineral phases. In general, poor results (strongly discordant age spectra) were obtained for feldspars (systematically zoned with albite patches and/or exsolutions), leucite and amphibole (spinoidal exsolution). Also, whole-rock, porphyritic

samples and intrusive rock types are usually characterized by inhomogeneous and relatively high 37 Ar 39 Ar and non-concordant apparent age spectra. In particular, whole-rock samples of potassic alkaline complexes, which are feldspars, nepheline and leucite rich, yielded systematically discordant age spectra probably due to the sodium-potassium exchanges by intergranular fluids up to low hydrothermal temperatures (e.g. leucite-nepheline analcimitization and K-Ca feldspar formation of Comin-Chiaramonti *et al.*, 1979 and of Comin-Chiaramonti, 1979). In contrast, the best results (concordant age spectra, 37 Ar/ 39 Ar and 36 Ar/ 39 Ar isotopic spectra, consistent with the chemical analyses of the analyzed material) were obtained for lava whole rocks (mainly sodic alkaline rock types) and chiefly for non altered biotites ($K_2O = 9-10.5$ wt%; Comin-Chiaramonti & Gomes, 1995). Considering the generally low 40 Ar/ 39 Ar, consistent with the high K/Ca of the microprobe analyses, biotite analyses particularly yield robust age data, which are not affected by secondary alteration. A total of 33 samples yielded 40 Ar/ 39 Ar plateau and mini-plateau ages and are discussed in this section. A summary of the geochronological results is presented in Table 2, the complete data set is available from the GSA data repository (location XXXXXXXXXXXXXX).

Alto Paraguay

Biotite separates were analyzed for the evolved Na-alkaline magmatic (intrusive) rocks from North to South: Cerro Boggiani, Cerro Siete Cabezas, and a small stock South of Cerro Siete Cabezas (Fig. 3). The samples yielded plateau ages which range from 240.6 ± 0.4 to 241.9 ± 0.4 Ma and are defined by 8-12 successive heating steps and more than 85% of the total released gas. Plateau steps are characterized by relatively homogeneous and low 37 Ar/ 39 Ar, confirming that the analyzed material was "fresh" biotite. Inverse isochron ages (40 Ar/ 39 Ar vs 36 Ar/ 39 Ar) are indistinguishable from plateau ages, yield slightly larger errors and initial 40 Ar/ 36 Ar intercepts overlapping atmospheric values suggesting absence of excess 40 Ar component. Thus the obtained plateau ages indicate that Alto Paraguay sodic magmatism occurred at about 241 Ma during a short time interval (mean age 241.5 ± 1.3 Ma, corresponding to an Anisian age).

The integrated age $(242.0 \pm 1.6 \text{ Ma})$; no plateau age obtained) of the Pão de Açucar trachyphonolite (Velázquez *et al.*, 1996) is concordant with the plateau ages of the other samples.

Rio Apa and Amambay

Biotite separates of three samples (one basanite dyke from Valle-mí, one lava flow from Cerro Chiriguelo and a glimmeritic vein from Cerro Sarambí) yielded plateau ages defined by 92-95% of the total released gas and range from 137.6 ± 0.7 to 139.5 ± 0.5 Ma (Fig. 4). Very low 37 Ar/ 39 Ar of plateau steps indicates that the analyzed materials were pure biotite. Isochron ages are concordant with plateau ages and yield atmospheric initial 40 Ar/ 36 Ar. Thus, the obtained ages (mean age 138.0 ± 1.6 Ma) are robust evidence of carbonatitic-potassic magmatism emplaced in the northern region of Eastern Paraguay before the onset of Paraná-Angola-Etendeka flood

volcanism. Notably, potassic alkaline magmatism of similar age (139 \pm 3 Ma; Comin-Chiaramonti *et al.*, 2005b) occurred in SE Bolivia (Velasco complexes).

Tab. 1. Previous radiometric ages for magmatic rocks from Alto Paraguay and Eastern Paraguay. Abbreviations: WR, whole rock; Am, amphibole; Bi, biotite; FC, felsic concentrates; AF, alkali feldspar; Tit, titanite; Ap, apatite. Data source: 1. Velazquez *et al.*, 1996; 2. Gomes *et al.*, 1995; 3. Comte & Hasui, 1971; 4. Amaral *et al.*, 1967; 5. Gibson *et al.*, 1995a; 6. Eby & Mariano, 1992; 6a. Sonoki & Garda, 1988; 7. Bitschene, 1987; 8. Velazquez *et al.*, 1992; 9. Palmieri & Arribas, 1975; 10. Comin-Chiaramonti *et al.*, 1997.

REGION/LOCALITY	Occurrence	Rock-type	Material	Method	Age(Ma)	Re.
ALTO PARAGUAY:						
Sodic magmatism						
Cerro Siete Cabezas Stock		Nepheline syenite	Am	K/Ar	227.9 ± 7.8	1
Cerro Siete Cabezas	Stock	Nepheline syenite	Bi	K/Ar	249.0 ± 3.0	1
Cerro Siete Cabezas	Stock	Syenite	Am	K/Ar	229.8 ± 8.3	1
Cerro Siete Cabezas	Stock	Syenite	Bi	K/Ar	244.4±10.4	1
Cerro Siete Cabezas	Stock	Syenite - Quartz syenite	AF - WR	Rb/Sr	255 ± 11	1
				erorchron		
Cerro Siete Cabezas	Stock	Nepheline syenite	Am	Ar/Ar	236.0 ± 1.6	2
Cerrito	Stock	Nepheline syenite	Bi	K/Ar	253.2 ± 9.2	1
Fecho dos Morros	Stock	Nepheline syenite	Am	K/Ar	212.8±14.8	1
Pão de Açucar	Stock	Nepheline syenite	Am	K/Ar	233.2 ± 7.2	1
Pão de Açucar	Stock	Nepheline syenite	Bi	K/Ar	248.3 ± 5.3	1
Pão de Açucar	Lava flow	Phonolite	WR	K/Ar	219.1±13.3	3
Pão de Açucar	Lava flow	Trachyphonolite	Bi	Ar/Ar	242 ± 1.6	2
Pão de Açucar	Stock	Nepheline syenite	Bi	K/Ar	244.6	4
Pão de Açucar	Stock	Nepheline syenite	Bi	K/Ar	241.7	4
Pão de Açucar	Stock	Nepheline syenite	AF	K/Ar	211.3	4
Pão de Açucar	Stock	Nepheline syenite	Am	K/Ar	209.6	4
Cerro Boggiani	Stock	Nephelinic syenite	Am	K/Ar	234.6±13.7	1
Cerro Boggiani	Stock	Nepheline syenite	Am	K/Ar	234.0 ± 9.0	1
Cerro Boggiani	Lava flow	Peralkaline phonolite	WR	K/Ar	236.7±10.9	1
Cerro Boggiani,		Nepheline syenite	WR, Bi,	Rb/Sr	255±11	1
Fecho dos Morros,		Nepheline syenite,	Am, AF			
Cerrito		Peralkaline phonolite				
RIO APA: Potassic		-				
magmatism						
Valle-mì	Dyke	Basanite	WR	K/Ar	142 ± 2	5
AMAMBAY						
Cerro Chiriguelo	Stock	Ca-carbonatite	Bi	K/Ar	128 ± 5	6
Cerro Chiriguelo	Lava flow	Trachyte	Bi	K/Ar	146.7 ± 9.2	6a
Cerro Chiriguelo	Lava flow	Trachyte	WR	K/Ar	138.9 ± 9.2	6a
Cerro Sarambi	Dyke	Syenite	WR	K/Ar	140±1	5

Tab. 1. Continuation

REGION/LOCALITY	Occurrence	Rock-type	Material	Method	Age(Ma)	Re.
Arroyo Gasory	Dyke	Trachyte	Tit	Fission- track	137±7	6
Arroyo Gasory	Dyke	Trachyte	Ap	Fission- track	145±8	6
CENTRAL						
PROVINCES (ASU):						
Potassic magmatism						
Cerro Km 23	Stock	Theralite	Bi	K/Ar	131.9 ± 5.0	7
Cerro Km 23	Dyke	Basanite	WR	K/Ar	115.8 ± 4.2	7
Ybytyruzù (Cerro	Lava flow	Trachyphonolite	Bi	K/Ar	125.9 ± 4.6	7
Acatí)						
Ybytyruzù (Cerro Boni)	Lava flow	Latite	Bi	K/Ar	124.6±4.2	7
Ybytyruzù (Cerro Itatí)	Lava flow	Phonotephrite	Bi	K/Ar	128.8±4.6	7
Mbocayaty	Stock	Nepheline syenodiorite	AF	K/Ar	130.0±3.4	8
Mbocayaty	Stock	Nepheline syenodiorite	Bi	K/Ar	129.2 ± 6.8	8
Mbocayaty	Stock	Essexite	Bi	K/Ar	128.2±4.5	7
Mbocayaty	Stock	Essexite, Nedpheline	WR, Bi,	Rb/Sr	126.5±7.6	8
3 3		syenodiorite	ΑF	isochron		
Aguapety Portón	Stock	Malignite	WR	K/Ar	138.1±4.8	7
Aguapety Portón	Stock	Essexite	Bi	K/Ar	132.9±5.5	7
Aguapety Portón	Stock	Essexite, Malignite	WR, Bi,	Rb/Sr	128.2±4.5	8
Surface		, &	AF	isochron		
Potrero Ybaté	Stock	Nepheline syenodiorite		Rb/Sr	126.5±7.6	8
		1 3	AF	isochron		
Potrero Ybaté	Stock	Nepheline syenodiorite	AF	K/Ar	127.8±5.6	8
Sapucai	Stock	Essexite	WR	K/Ar	131.0 ± 8.2	9
Sapucai	Lava flow	Phonolite	WR	K/Ar	136.4±5.1	9
Sapucai	Dyke	Basanite	WR	K/Ar	119.6±7.2	9
Sapucai	Lava flow	Alkali basalt	WR	K/Ar	131.2 ± 5.1	9
Sapucai	Lava flow	Trachybasalt	WR	K/Ar	122.0 ± 4.0	2
Sapucai	Dyke	Phonotephrite	WR	K/Ar	119.0±4.0	2
Sapucai	Dyke	Phonolite	WR	K/Ar	121.0±4.0	2
Sapucai	Dyke	Trachybasalt	WR	K/Ar	119.0±4.0	2
Sapucai	Dyke	Basanite	WR	K/Ar	118.0±4.0	2
Sapucai Dyke		Phonotephrite	WR	K/Ar	119.0±4.0	2
Sapucai	Stock	Theralite, Syenogabbro		Rb/Sr	126.5±7.6	8
1		, , , ,	AF	isochron		
Cerro Santo Tomás	Stock	Syenogabbro	Bi	K/Ar	126.0±4.5	7
Cerro Santo Tomás	Stock	Syenogabbro	FC	K/Ar	136.8±5.0	7
Cerro Santo Tomás	Stock	Essexite	WR	K/Ar	136.5±10.2	9

Tab. 1. Continuation

REGION/LOCALITY	Occurrence	Rock-type	Material	Method	Age(Ma)	Re.
Cerro Santo Tomás	Dyke	Basanite	Bi	K/Ar	130.1±4.8	7
Cerro Santo Tomás	Dyke	Basanite	Bi	K/Ar	127.9 ± 4.8	7
Cerro Santo Tomás	Stock	Nepheline	Bi	K/Ar	132.0±11.5	3
		syenodiorite				
Cerro Santo Tomás	Stock	Syenogabbro	WR, Bi,	Rb/Sr	128.0 ± 8.0	7
			AF	isochron		
Cerro Santo Tomás	Stock	Syenodiorite	WR, Bi,	Rb/Sr	126.5 ± 7.6	8
			AF	isochron		
Cerro Acahay	Dyke	Trachybasalt	WR	K/Ar	118.0 ± 4.0	2
Cerro Arrúa-í	Stock	Nepheline	Bi	K/Ar	132.3 ± 8.4	8
		syenodiorite				
Cerro Arrúa-í	Stock	Nepheline	WR, Bi,	Rb/Sr	126.5 ± 7.6	8
		syenodiorite	AF	isochron		
Sodic magmatism						
Sapucai	Dyke	Na-Tephrite	WR	K/Ar	66.0±2.0	2
Sapucai	Dyke	Na-Tephrite	WR	K/Ar	32.8±0.9	2
Cerro Gimenez	Plug	Na-Phonolite	WR	K/Ar	66.0 ± 4.6	8
MISIONES: Sodic						
magmatism	D1	3.6.1 1.11.17	WD	T7 / A	120.5	1.0
Estancia Guavira-y	Plug	Melanephelinite	WR	K/Ar	120±5	10
ASUNCIÓN: Sodic						
magmatism	D1	A 1	WD	TZ / A	20.012.2	7
Cerro Patiño	Plug	Ankaratrite	WR	K/Ar	38.8±2.3	7
Limpio	Plug	Melanephelinite Ankaratrite	WR	K/Ar	50.2±1.9	7
Cerro Verde	Plug	Ankaratrite Ankaratrite	WR WR	K/Ar K/Ar	57.0±2.3 58.4±2.2	7 7
Villa Hayes Cerro Ñemby	Plug Plug	Melanephelinite		K/Ar	38.4±2.2 45.7±1.8	7
Remanso Castillo	Dyke	Melanephelinite	WR	K/Ar	43.7±1.8 40.6±1.7	7
Cerro Confuso	Plug	Phonolite	WR	K/Ar	55.3±2.1	7
Cerro Confuso	Plug	Phonolite	WR	K/Ar	55.5±2.1 60.9±4.4	7
Cerro Confuso	Plug	Phonolite	WR	K/Ar	59.3±2.4	7
Nueva Teblada	Plug	Melanephelinite	WR	K/Ar	46.3±2.0	7
Nueva Teblada	Plug	Melanephelinite	WR	K/Ar	56.7±2.3	7
Cerro Lambaré	Plug	Melanephelinite	WR	K/Ar	48.9±2.0	7
Cerro Lambaré	Plug	Melanephelinite	WR	K/Ar	48.9±2.0 48.9±2.2	7
Cerro Tacumbú	Plug	Melanephelinite	WR	K/Ar	46.0 ± 7.0	3
Cerro Tacumbú	Plug	Melanephelinite	WR	K/Ar	41.3±1.8	7
CCITO I acuillou	1 145	Meranephenine	** 17	18/111	r1.J±1.0	,

Tab. 2. Summary of obtained plateau, mini-plateau and integrated ⁴⁰Ar/³⁹Ar ages; plateau defined by > 70% of total released gas; mini-plateau, 50₃70% of total released gas, are shown with *; (1) refers to mini-plateau age defined by 40% Ar. BGC: Berkeley Geochronology Center, USA; USP: Geochronology Research laboratory, São Paulo University, Brazil.

REGION/LOCALITY	Laboratory	Rock-type	Material	Plateau Age (Ma)	Isochron Age (Ma)	MSWD	40 _{Ar/} 36 _{Ar} intercept
ALTO PARAGUAY							тистесри
1. Stock 1	BGC	Syenite	Bi	240.6±0.4	240±2	1.3	299±88
2. Cerro Siete	BGC	Syenite	Bi	241.9±0.4	239±3	1.1	313±82
Cabezas	200	e y carro			257 5		010 02
3. Cerro Boggiani	USP	Phonolite	Bi	241.3±0.7	241±2	0.9	342±74
RIO APA							
1. Valle-mí	BGC	Basanite (dyke)	Bi	138.7 ± 0.2	139.0 ± 0.3	1.9	187±123
AMAMBAY							
1. Cerro Chiriguelo	BGC	Trachyte	Bi	137.6 ± 0.7	138.1±1.7	0.6	184±97
Cerro Sarambí	BGC	Glimmerite	Bi	139.3 ± 0.5	139.1±0.9	0.2	214±104
		(vein)					
CENTD AT							
CENTRAL							
PROVINCES							
Ybytyruzú 1. Cerro Km 23	LICD	Essexitic	Bi	127.7+0.1*			
1. Cerro Km 23	USP		ы	127.7±0.1*			
2. Cerro San Benito	USP	gabbro Essexitic	Bi	127.4±0.3	127.1±1.9	1.3	394±187
2. Cello Sali Dellito	USF	gabbro	Di	127.4±0.3	127.111.9	1.3	39 4 ±107
3. Cerro Santa Elena	BGC	Essexite	Bi	125.6±0.2	126.2±0.5	1.2	194±105
Villarrica	DGC	Loscatte	Di	123.0±0.2	120.2-0.3	1.2	174±103
7. Aguapety Portón	BGC	Essexite	Bi	126.2±0.2	127.2±0.7	0.35	204±95
Serrania de Ybytymy	DGC	Listerite	Di	120.2=0.2	127.2-0.7	0.55	201-75
11. Cerro Cañada	USP	Alkali gabbro	Bi	126.1±0.5	127.6±1.4	1.7	114 ± 50
11A. Cerro Cañada	BGC	Ijolite	Bi	126.3 ± 0.2		0.14	304±110
Cerro San José		-,					
20. Cerro San José	USP	Syenogabbro	Bi	126.4±0.4*	126.4±3.9	0.81	306±221
20B. Cerro San José	USP	Syenogabbro	Bi	128.5±0.3			
Potrero Ybaté		<i>y E</i>					
23. Potrero Ybaté	USP	Nepheline	Bi	124.1±0.6			
		syenodiorite					
Sapucai		-					
25A. Sapucai (Cerro	USP	Essexite	Bi	124.6 ± 0.7	127.1 ± 1.4	0.76	198±123
Verde)							
25B. Sapucai (Cerro	USP	Trachyphonolite	Bi	126.4 ± 0.2	128.6 ± 2.9	2.76	138 ± 244
Fidel)							
25 C. Sapucai	BGC	Trachyandesite	Bi	126.2 ± 0.1	126.2 ± 0.7	0.10	311±52
		(dyke)					

Tab. 2. Continuation

REGION/LOCALITY	Laboratory	Rock-type	Material	Plateau Age (Ma)	Isochron Age (Ma)		40 _{Ar/} 36 _{Ar} intercept
Paraguarí							
27. Cerro Santo	USP	Nepheline	Bi	128.8±0.4*	127.7±1.1	2.1	383 ± 123
Tomás		syenodiorite					
27A. Cerro Santo	USP	Basanite (dyke)	Bi	127.2 ± 0.6	129.2±3.1	1.0	226±156
Tomás							
Acahay 30. Acahay	USP	Trachybasalt	WR	127.0±0.2	126.5±1.5	0.10	294±12
30. Acanay	USI	(lava flow)	WIX	127.0±0.2	120.5±1.5	0.10	29 4 ±12
30A. Acahay	USP	Alkali gabbro	Bi	123.6±0.5*			
Yaguarón	OBI	rinan gaooro	D.	123.0=0.5			
33. Cerro Arrua-I	USP	Nepheline syenodiorite	WR	129.0±0.2*	126.2±1.7	2.1	411±152
MICIONEC							
MISIONES 1. Estancia Guavira-y	USP	Melanephelinite	WR	119.8± 0.8*	118±7	2.1	336±77
1. Estancia Guavita-y	USF	(lava flow)	WIX	119.6± 0.6	110-7	2.1	330±11
2. Estancia Ramirez	USP	Melanephelinite	WR	118.3±0.6*			
2. 25,000 to 100 to 1	0.01	(lava flow)	,,,,,,	110.0 0.0			
3. Cerro Caa Jhovy	USP	Peralkaline	WR	117.9±0.9(1))		
•		phonolite (lava		117.5=0.5			
		dome)					
4. Cerro Guayacan	USP	Tephrite (lava flow)	WR	117.2±0.2	119.0±1.3	1.9	257±47
ACIDICIÓN							
ASUNCIÓN 1. Cerrito	USP	Melanephelinite	WR	56.0±0.5*			
1. Centio	USF	(lava flow)	WIX	30.0±0.3			
2. Benjamin Aceval	USP	Melanephelinite	WR	56.4±0.9*			
2. Benjamm 1100 var	OBI	(lava flow)	****	20.1=0.7			
3. Cerro Verde	USP	Ankaratrite (lava	WR	61.3±0.3*			
		flow)					
4. San Jorge	USP	Ankaratrite (lava	WR	57.0 ± 0.3			
		flow)					
Cerro Tacumbú	USP	Ankaratrite (lava	WR	58.4±0.4*			
. ~.	***	flow)		·			
6. Ñemby	USP	Ankaratrite (lava	WR	60.7 ± 0.6	59±2	0.7	434±130
		flow)					

Central province (ASU)

The largest data set concerns the post-tholeitic magmatism from the ASU region. ⁴⁰Ar/³⁹Ar analyses have been performed on a total of over 18 biotite separates from representative samples and on six whole-rock specimens. Plateau or mini-plateau ages have been obtained on ten magmatic complexes, including the largest ones, i.e. the Sapucai and Acahay alkaline complexes, and including intrusives, as well as lava flows (Figs. 5). The ten plateau ages (obtained on nine

biotite and one whole-rock sample) range from 124.6 ± 0.7 (Sapucai, Cerro Verde) to 128.5 ± 0.3 Ma (Cerro San José). Inverse isochron ages are concordant with plateau ages except for the youngest (Sapucai Serro Verde: isochron = 127.1 ± 1.4 Ma) and oldest sample (Cerro San José, no valid isochron age). Initial 40 Ar/ 36 Ar overlap atmospheric values (despite large error on this initial value, due to the generally high 40 Ar/ 39 Ar), suggesting a negligible role for excess 40 Ar. No significant age difference is apparent between intrusives and volcanics.

Thus, the highy concordant plateau ages suggest that the peak activity of the ASU potassic magmatism occurred at 126.4 Ma (mean of the plateau ages = 126.4 ± 0.4 Ma) and was emplaced in a short time span, about 5-6 Ma after the peak activity of the Paraná tholeitic flood volcanism (133-132 Ma; Renne *et al.*, 1994).

This Aptian-Barremian mean and peak activity age for the potassic ASU magmatism is confirmed, but the total duration is slightly extended (123.6 ± 0.5 Ma to 129.0 ± 0.2 Ma) if miniplateau ages are also considered.

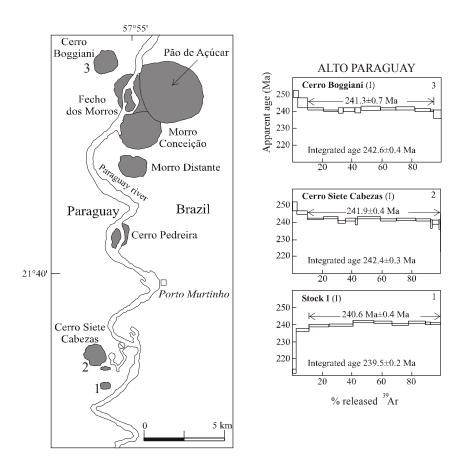


Fig. 3. Sketch map showing the main outcrops along Alto Paraguay river (cf. Fig.2 and Table 2) and the 40 Ar/ 39 Ar spectra. Arrows on apparent age diagrams indicate steps included in age plateau. 2 σ errors are shown.




Fig. 4. 40 Ar/39 Ar age spectra from Amambay and Rio Apa regions from Eastern Paraguay (cf. Fig.2 and Tab.2).

Misiones province

Whole-rock samples from three lava flows and one lava dome of sodic affinity were analyzed (Fig. 6). The specimen from Cerro Guyacan yielded a plateau age of 117.2 ± 0.2 Ma, which is slightly lower than its isochron age (119.0 ± 1.3 Ma; atmospheric initial 40 Ar/ 36 Ar). Similar miniplateau ages have been obtained for the specimens from Estancia Guavira-y (119.8 ± 0.3 Ma) and Estancia Ramirez (118.3 ± 0.6). The mean of the plateau and mini-plateau ages (118.3 ± 1.6 Ma) indicate that Misiones magmatic activity occurred at about 118 Ma (Aptian, late Early Cretaceous), roughly corresponding to the youngest age detected for the Florianópolis (119 Ma; Raposo *et al.*, 1998), Ponta Grossa (120 Ma; Renne *et al.*, 1996b) and Santos-Rio de Janeiro tholeitic dykes along the southeastern coast of the Brazil (Renne *et al.*, 1993; Turner *et al.*, 1994).

CENTRAL PROVINCE

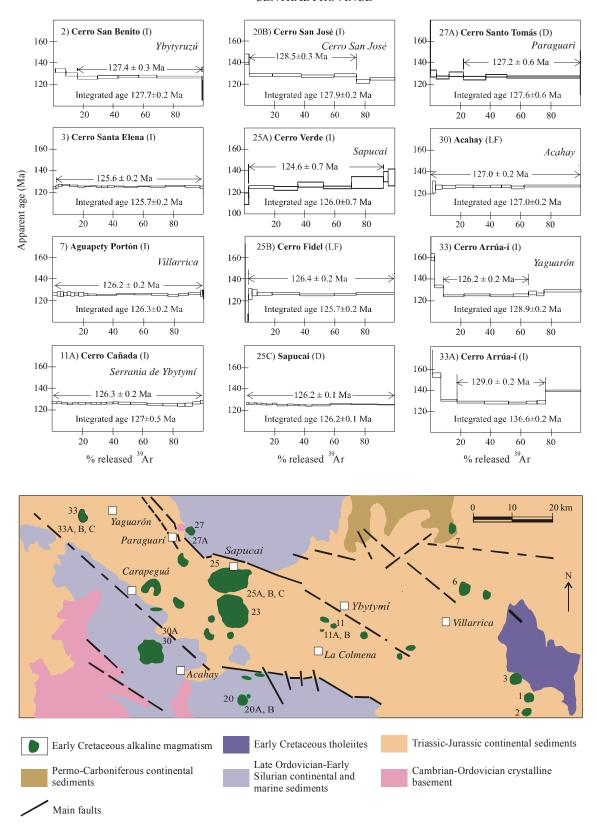


Fig. 5. Representative ⁴⁰Ar/³⁹Ar age spectra (best results) for the potassic Central Province rock types and a sketch map showing the location of the samples numbered as in Table 2. I: intrusive; LF: lava flow; D, dyke.

Asunción province

A total of one plateau age and five mini-plateau ages have been obtained on lava flow whole-rock samples from the Na-magmatic Asunción province (Fig. 7). The mini-plateau ages range from 56.0 ± 0.5 to 61.3 ± 0.6 Ma, whereas the sample from the Nemby ankaratrite yielded a plateau age at 60.7 ± 0.6 Ma. This latter sample yield an isochron age (59 ± 2) with an atmospheric initial argon isotopic ratio. By contrast, no isochron ages were obtained for samples yielding mini-plateau ages. Thus, a Paleocene age is suggested for the Asunción province (average of plateau and mini-plateau ages = 58.7 ± 2.4 Ma) even though it should be noted that the age and duration of the sodic alkaline events is generally less well constrained than for the potassic alkaline events. These Early Cretaceous ages are comparable with those reported for some potassic alkaline complexes along the Cabo Frio Lineament (cf. Thompson *et al.*, 1998).

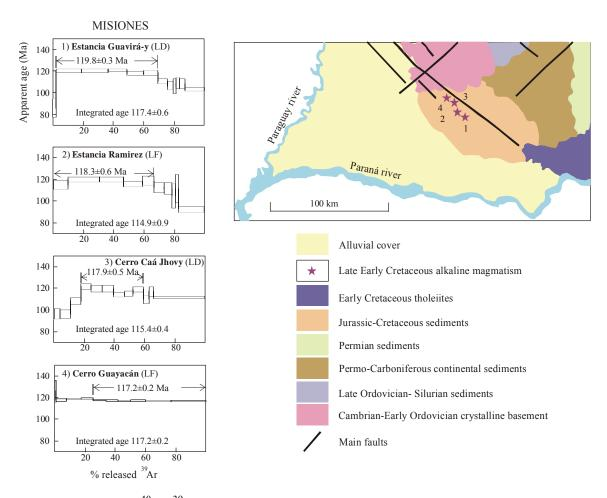


Fig. 6. Representative ⁴⁰Ar/³⁹Ar age spectra for the Misiones Province and sketch map with the location of the samples numbered as in Table 2 (cf. Fig. 2).

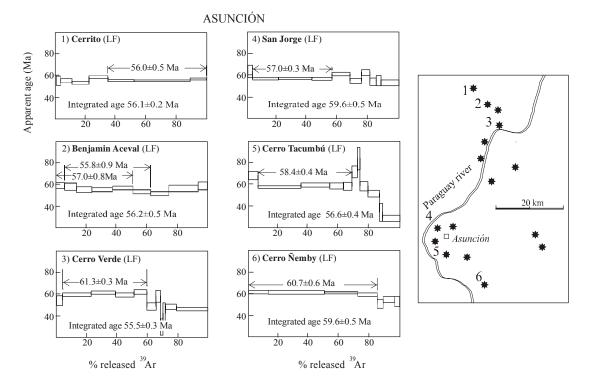


Fig. 7. ⁴⁰Ar/³⁹Ar age spectra for the Asunción Province and sketch map showing the location of samples numbered as in Table 2 (cf. Fig. 2). Note the prevailing mini-plateau (see text).

COMPARISON WITH AGES OF VOLCANIC ROCKS FROM THE PARANÁ-ANGOLA-ETENDEKA SYSTEM (PAE)

Continental flood basalts from PAE cover an area of over 1.5 x 10⁶ km². The PAE province has two main associated tholeiitic dyke swarm, one trending NW-SE (Ponta Grossa; cf. Fig. 8 and Piccirillo *et al.*, 1990) and the other approximately paralleling the coast, i. e. trending N-S (Florianópolis and Etendeka; Raposo *et al.*, 1998, Erlank *et al.*, 1984) and with ~ENE-WSW attitude (Santos-Rio de Janeiro, Brazil, and Kwanza, Angola; Comin-Chiaramonti *et al.*, 1983, Marzoli *et al.*, 1999). The NW-SE trending Ponta Grossa dykes are confined to South America and are parallel to the Mesozoic rift-controlled basins, e.g. in Paraguay (Riccomini *et al.*, 2005) and in Argentina (Salado and Colorado basins of Hawkesworth *et al.*, 1999, 2000). These basins reflect significant NE-SW extension in the Mesozoic which is not apparent in southern Africa (cf. Hawkesworth *et al.*, 2000), although the Moçamedes Arch may be considered, to some extent, the symmetrical NE-SW expression of the Ponta Grossa Arch (cf. Comin-Chiaramonti *et al.*, 1991).

The ⁴⁰Ar/³⁹Ar ages of the PAE basaltic flood tholeiites and Ponta Grossa dyke swarm suggest that tholeiitic peak activity occurred at 133-130 (Renne *et al.*, 1992, 1993, 1996; Turner *et al.*, 1994; Stewart *et al.*, 1996; Ernesto *et al.*, 1999; Hawkesworth *et al.*, 1999; Marzoli *et al.*, 1999; Kirstein *et al.*, 2001). A slightly later generation of tholeiitic magmatism, i.e. 129-119 Ma, is represented by the coast-parallel dyke swarms (Florianópolis, Santos-Rio de Janeiro, Kwanza

and Horingbaai: cf. inset of Fig. 8), indicating a tendency for younger tholeitic dykes to concentrate towards the continental margins during the final stages of the main immediately preceding the opening of the South Atlantic ocean (cf. Raposo *et al.*, 1998). Notably, the latter younger tholeitic dykes have an age close to the age of the ASU potassic magmatism (126.4 Ma).

On the other hand, distinct age intervals (K/Ar data, mainly) are apparent in the whole PAE system for the alkaline and alkaline-carbonatite complexes (Comin-Chiaramonti & Gomes, 2005, and references therein; cf. Fig. 8):

- A) Pre-tholeitic, i.e. 139-137 Ma (Early Cretaceous) potassic alkaline complexes occur in Angola (Moçamedes Arch; Alberti *et al.*, 1999 and references therein), Namibia (Milner *et al.*, 1995) and eastern Bolivia (Velasco complexes, Ar/Ar plateau age Comin-Chiaramonti *et al.*, 2005b).
- B) Syntholeiitic, i.e. 129 ± 2 Ma (Early Cretaceous) potassic alkaline magmatism occurs in Brazil (Santa Catarina State, Ponta Grossa Arch), Uruguay and Angola (Alberti *et al.*, 1999; Ruberti *et al.*, 2005a,b). In Namibia the alkaline rock types slightly post-date (129-123 Ma) the main PAE eruptive phase (Stewart et al., 1996; Peate, 1997; Hawkesworth *et al.*, 1999). These first two events are generally represented by "low-Ti" potassic rocks (cf. Gibson *et al.*, 1995a,b).
- C) Post-tholeiitic, i.e. 109-106 Ma (late Early Cretaceous), potassic magmatism outcrops in Brazil (Ponta Grossa Arch; Ruberti *et al.*, 2005a), whereas Late Cretaceous (95 Ma; Ar/Ar plateau age) sodic magmatism occurs in Angola (Kwanza basin; Marzoli *et al.*, 1999).
- D) Late Cretaceous, i.e. 81 ± 7 Ma alkaline rocks, both of potassic and sodic affinity, outcrop in Brazil (Rio Grande do Sul and Santa Catarina States, Ponta Grossa Arch, Serra do Mar, Alto Paranaíba, Goiás and Mato Grosso States), Bolivia (Candelaria) and Namibia (Comin-Chiaramonti & Gomes, 2005). In particular, the alkaline magmatism from Alto Paranaíba and Santa Catarina districts (Brazil) is represented by "high-Ti" rock types of kamafugitic affinity (cf. Gibson *et al.*, 1995a,b). The spatial distribution of Late Cretaceous alkaline magmatism suggests a close correlation between cratonic blocks (cb) and associated mobile belts (mb), e.g. São Francisco cb / Araçui mb, Congo cb / Damara mb, Luis Alves cb / Ribeira-Dom Feliciano mb (cf. Trompette, 1994, Kröner & Cordani, 2003).
- E) Paleocene and Eocene alkaline magmatism is preserved in Brazil (i.e. 61 ± 4 Ma: Cabo Frio Lineament; Comin-Chiaramonti & Gomes, 1995, 2005) and in Namibia (49 Ma: Cooper & Reid, 2000), respectively.

If a comparison is made with the age of the alkaline rocks from Eastern Paraguay, all the age intervals are present, except for the Triassic and Late Cretaceous magmatism, respectively. In particular, the alkaline complexes from symmetrical lineaments of the African counterpart compared with the Paraná basin (cf. Fig. 8), e.g. Moçamedes Arch and Damara belt (northwest

Namibia), display ages similar to the alkaline complexes from Brazil (Ponta Grossa Arch) and Paraguay (ASU graben), respectively (Alberti *et al.*, 1999; Le Roex & Lanyon, 1998, and references therein).

MAIN GEOCHEMICAL CHARACTERISTICS OF MAGMATISM FROM EASTERN PARAGUAY AND COMPARISON WITH MAGMATISM FROM THE PARANA'-ANGOLANAMIBIA SYSTEM.

IE (Incompatible Elements) patterns, LILE (Large Ion Lithophile Elements) vs HFSE (High Field Strenght Elements) ratios, and Sr-Nd-Pb isotopic compositions indicate that the six magmatic events that occurred in Eastern Paraguay were generated from geochemically distinct (enriched vs. depleted) mantle sources. This section is based on previous work, namely Comin-Chiaramonti & Gomes (1995, 2005), Castorina *et al.* (1997), Comin-Chiaramonti *et al.* (1991; 1997; 1999; 2001), Alberti *et al.* (1999), and references therein. The geochemical data of the Paraguay rocks are compared with those of tholeiitic and alkaline rocks that occurred in the PAE province and in a contiguous region of South America and south-western Africa from the Early Cretaceous to Paleogene (Fig. 8). Some chemical analyses representative of the most "primitive" alkaline rock-types are reported in Appendix.

Incompatible elements

The IE patterns of the Alto Paraguay sodic magmatic rocks (considering the less evolved rocks, i.e. nepheline syenites, $SiO_2 = 55$ wt% and MgO = 2.5 wt%) largely reflects their differentiated composition (e.g. negative Sr and Ti spikes), yet features like positive Nb-Ta anomalies are most probably primary, i.e. related to the mantle source of the parent magmas (Fig. 9).

The pre- and post-tholeiites potassic alkaline rocks (from Rio Apa-Amambay and ASU, respectively; cf. Figs. 4 and 5) are low-Ti variants, according to Gibson *et al.* (1995a), and display quite similar IE patterns, in general characterized by LILE enrichment and HFSE depletion (Fig. 9A). Notably, high-titanium potassic rocks are typical of Late Cretaceous potassic magmatism in the APIP and Namibia suites which, in contrast, are characterized by HFSE enrichment (cf. Gibson *et al.*, 1995a, b).

The Cretaceous low- and high-Ti Paraná flood tholeiites are distinct in terms of their relatively low elemental abundances and high LILE/HFSE ratios (Fig. 9B). In general, the marked Ta-Nb negative spike of the Paraná tholeiitic basalts is similar to that of the potassic alkaline magmas from Eastern Paraguay, but marks a clear difference with the Mesozoic to Cenozoic sodic alkaline rocks from Paraguay and with Ocean Island basalts (OIB) of the southern Atlantic islands of Tristan da Cunha and Trindade (Fig. 9C and D).

In detail, similar to the whole Paraná basin, in Paraguay the high-Ti tholeiites have IE abundances higher than the coeval low-Ti analogues and negative Sr anomaly (cf. Comin-Chiaramonti *et al.*, 1999; 2004). The upper Late Cretaceous (Misiones, SJB) and Paleocene (Asunción) sodic alkaline rocks display almost identical IE patterns. With respect to the potassic alkaline magmatism, the Early Cretaceous and Paleocene sodic events differ, in general, by a marked negative K spike and positive HFSE spikes (Fig. 9C, F), with a general pattern similar to the Tristan da Cunha and Trindade ocean island magmas and, to some extent, also to the Early Cretaceous potassic alkaline mafic rocks from Angola and Namibia (Fig. 9D).

In summary, the IE suggest a common signature for potassic alkaline magmatism from Paraguay and PAE tholeiitic magmas, whereas Paraguay sodic alkaline rocks display similar IE patterns to Atlantic OIBs and African potassic alkaline basalts. Strongly LREE-enriched patterns suggest that Paraguayan potassic and sodic alkaline magmas issued from a garnet-bearing peridotite, yet their mantle source compositions were clearly distinct both in terms of IE composition and mineralogy. As proposed by Comin-Chiaramonti *et al.* (1997), the relative K enrichment of Eastern Paraguay potassic rocks suggests that a K-bearing phase (e.g. phlogopite) was not a residual phase during partial melting of the mantle. Phlogopite, instead, was probably a residual phase in the mantle source for the sodic alkaline rocks, as is consistent with the lower melting degree inferred for the sodic magmatism compared to the potassic (e.g. 4-6% and 6-11% melting, of a garnet mantle, respectively; Comin-Chiaramonti *et al.*, 1997; Velázquez *et al.*, 2006).

Considering "geodynamic indicators" (e.g. Pearce, 1983; Beccaluva *et al.*, 1991), as Nb/Zr vs Th/Zr and Ta/Yb vs Th/Yb (not shown; cf. Fig. 8 of Velázquez et al., 2006), the Misiones and ASU sodic rocks fall in the basalt array from non-subduction settings, i.e. MORB + WPB (cf Comin-Chiaramonti *et al.*, 1997), along with the data from volcanic rocks of the Argentina Central Rift and Bolivian Ayopaya complex. On the other hand, both SGF high- and low-Ti tholeiites and the ASU potassic rocks fall out of the field for non-subduction related compositions in the same diagrams (cf. Comin-Chiaramonti *et al.*, 1999). Utilizing the ΔNb parameter of Fitton et al. (1997), the magmatic rock types from Eastern Paraguay fit the field of Western Usa rift system (Basin + Range and lamproites: Fitton this volume, Fig. 10; cf. also the Appendix), for which it is suggested that the composition of the Early Basin and Range basalts is best explained by mixing with an enriched component, represented by lamproites, in the subcontinental lithosphere.

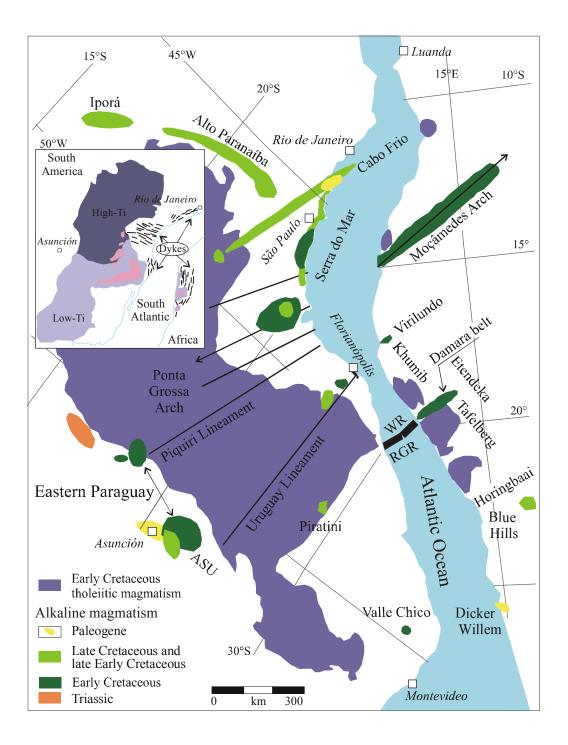


Fig. 8. Sketch map showing the distribution of alkaline occurrences in and around the Paraná-Angola-Etendeka system (modified after Comin-Chiaramonti *et al.*, 1997). RGR and WR, Rio Grande Rise and Walvis Ridge, respectively The arrows indicate the direction and dip of the main uplift of the Ponta Grossa and Moçamedes Arches. **Inset**: sketch map of the Paraná-Angola-Etendeka system (cf. Piccirillo & Melfi, 1988), where the arrows indicate the occurrences of the main dyke-swarms. The basaltic lavas are subdivided into broad high- and low-Ti groups, and late-stage rhyolites (dotted fields).

Sr-Nd isotopes.

The investigated rocks from Eastern Paraguay cover a wide range of Sr-Nd isotopic compositions (Fig. 10A) defining on the whole a trend similar to the low Nd array of Hart & Zindler (1989) (the "Paraguay array" of Comin-Chiaramonti *et al.*, 1995a,b). Due to the high Sr and Nd content of the most "primitive" alkaline rocks (and associated carbonatites) from Eastern Paraguay, Comin-Chiaramonti *et al.* (1997) suggested that the initial Sr-Nd isotopic ratios of such rocks can be considered to be crustally uncontaminated and, as a result, representative of the isotopic composition of the mantle source(s).

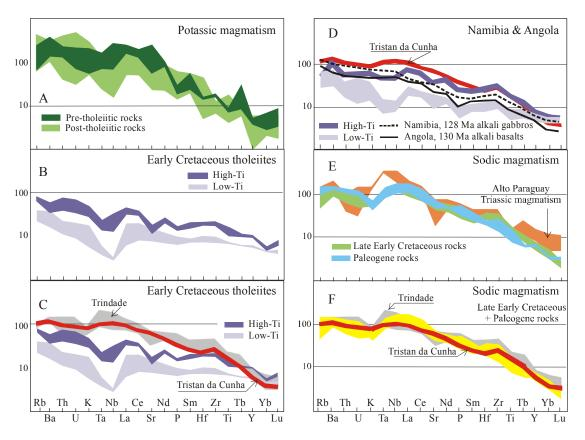


Fig. 9. Eastern Paraguay: incompatible elements (Comin-Chiaramonti & Gomes, 2005 and references therein) normalized to the primitive mantle (Sun & McDonough, 1989) representative of the compositions of the mafic K-alkaline rocks (A) and tholeiites (B), compared with Trindade and Tristan da Cunha basanites (C: Ewart *et al.*, 2004; Le Roex *et al.*, 1990; Marques *et al.*, 1999; Siebel *et al.*, 2000). D: high- and low-Ti "uncontaminated" tholeiitic basalts from Angola and Namibia compared with Namibia alkaline gabbros and Angola alkali basalts (Comin-Chiaramonti *et al.*, 1999; Alberti *et al.*, 1999; Ewart *et al.*, 2004) and with Tristan da Cunha basanites. E: Triassic sodic rocks (Alto Paraguay: nepheline syenites with SiO₂ = 55 wt% and MgO = 2.5 wt %), compared with sodic alkaline rocks with upper Late Cretaceous and Paleogene ages from Paraguay (Comin-Chiaramonti & Gomes, 2005). F: sodic mafic magmatism (late Early Cretaceous+Paleogene) compared with the field of Tridade and Tristan da Cunha basanites.

Initial 87 Sr/ 86 Sr (Sr_i) and 143 Nd/ 144 Nd (Nd_i) ratios range from the depleted quadrant to the enriched one. The potassic alkaline rocks, both pre- and post-tholeiites, have the highest initial Sr_i and the lowest Nd_i. Including the Cerro Chiriguelo and Sarambì carbonatites (Comin-Chiaramonti & Gomes, 1995), which occur associated with the pre-tholeiitic potassic rocks in northeastern Paraguay, Sr_i and Nd_i range from 0.70636 to 0.70721 and from 0.51194 to 0.51165, respectively. These values are quite distinct from those of the late Early Cretaceous sodic rocks (Misiones: ca. 118 Ma; Sr_i = 0.70486 \pm 0.00043, Nd_i = 0.51226 \pm 0.00015), and the Paleocene sodic rocks (ASU: ca. 60 Ma), which plots within the depleted quadrant (Sr_i = 0.70369 \pm 0.00011, Nd_i = 0.51268 \pm 0.00006) towards the HIMU-DMM mantle components.

In any case, on the basis of the isotopic compositions, it is possible to infer a time related (Early Cretaceous to Paleogene) progressive increase in the role of the depleted mantle domain(s) in the genesis of alkaline magmatism in Eastern Paraguay (Comin-Chiaramonti *et al.*, 1999). On the other hand, the sodic magmatism, including the Alto Paraguay sodic magmatism (Triassic), tend to plot near to the depleted quadrant. Notably, Sr_i and Nd_i of the "uncontaminated" tholeites (both high- and low-Ti) are intermediate between the potassic and sodic rocks (cf. Comin-Chiaramonti *et al.*, 1999).

The Sr-Nd isotopic variation of the Paraguayan alkaline rocks is larger than that of all other PAE alkaline magmatism. In Angola and Namibia, at the easternmost fringe of the Paraná-Etendeka system, Sr_i and Nd_i values for most Early Cretaceous Angolan K-alkaline-carbonatite complexes (Fig. 10B) vary between 0.70321 and 0.70466, and between 0.51273 and 0.51237, respectively, showing on the whole depleted characteristics relative to the Bulk Earth (cf. Alberti *et al.*, 1999). On the other hand, the Early Cretaceous alkaline-carbonatite complexes from Namibia have a similar Sr_i range (0.70351-0.70466), but almost constant Nd_i (0.51250 to 0.51244; Milner & Le Roex, 1996; Le Roex & Lanyon, 1998). Since the Sr-Nd isotopic compositions of these alkaline-carbonatitic magmas are insensitive to crustal assimilation (due to their high Sr and Nd contents; cf. Alberti *et al.*, 1999). Notably, regarding the source region of carbonatites, Bell & Blenkinsop (1989) suggest that their Sr_i and Nd_i data may result from large-scale reservoirs, one corresponding to a lithosphere keel and the other to the asthenosphere.

The Sr_i (0.70425 to 0.70595; av. 0.70527 \pm 0.00034) and Nd_i (0.51213 to 0.51280; av. 0.51224 \pm 0.00011) of the Early Cretaceous Brazilian rocks (Fig. 10C) are generally higher and lower, respectively, than those of the coeval rocks (both sodic and potassic) from Angola and Namibia (cf. Comin-Chiaramonti *et al.*, 1999, Comin-Chiaramonti & Gomes, 2005).

Late Cretaceous potassic alkaline-carbonatitic complexes have the following Sr_i and Nd_i mean values, respectively: Alto Paranaíba (APIP), $Sr_i = 0.70527 \pm 0.00036$ and $Nd_i = 0.51224 \pm 0.00006$ (Bizzi et al., 1994; Gibson *et al.*, 1995b, and references therein); Taiúva-Cabo Frio and Serra do Mar, $Sr_i = 0.70447 \pm 0.00034$ and $Nd_i = 0.51252 \pm 0.00008$ (Thompson et al., 1998); Lajes, $Sr_i = 0.70485 \pm 0.00053$ and $Nd_i = 0.51218 \pm 0.00022$ (Comin-Chiaramonti et al. 2002).

Note that the alkaline-carbonatite magmatism trends towards the Sr_i and Nd_i field delineated by the Late Cretaceous tholeites from Walvis Ridge and Rio Grande Rise (cf. Richarson et al., 1982; Gamboa & Rabinowitz, 1984).

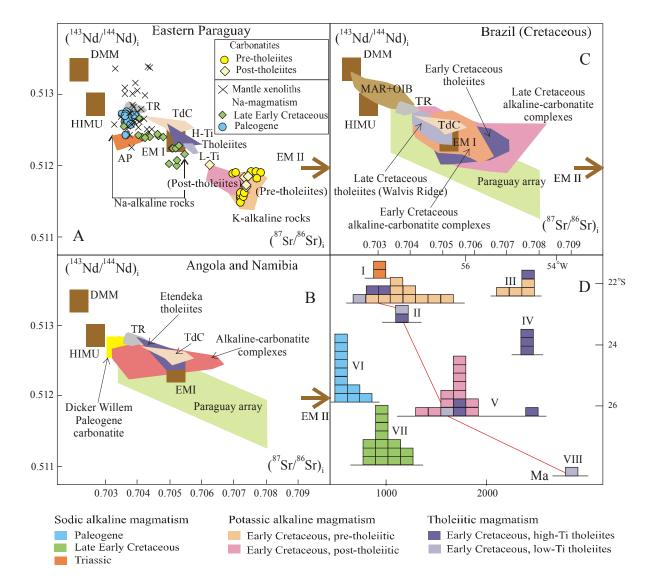


Fig. 10. Initial ⁸⁷Sr/⁸⁶Sr (Sr_i) vs. ¹⁴³Nd/¹⁴⁴Nd (Nd_i) diagram for magmatic rocks from Eastern Paraguay (A) compared with Angola and Namibia (B) and Brazil (C). AP, Alto Paraguay; TR: Trindade; TdC, Tristan da Cunha; H-Ti and L-Ti, high-Ti and low-Ti tholeiites, respectively. Data source and other symbols as in Fig. 9 and Comin-Chiaramonti *et al.*, 2001. DMM, HIMU, EMI and EMII fields after Zindler & Hart (1986), Hart & Zindler (1989) and Stracke *et al.*, 2005. D: distribution of TDM ages (Ma) in Eastern Paraguay: I, Alto Paraguay; II, Rio Apa; III; Amambay; IV Carayó; V, Sapucai; VI, Asunción; VII, Misiones; VIII, Encarnación. Colours as in D. Red line joins "L-Ti" tholeiites. Data sources: Comin-Chiaramonti & Gomes, 2005.

Despite uncertainties related to the Sm/Nd fractionation (f) during melting and magma differentiation (cf. Arndt & Goldstein, 1987), Nd model ages (depleted mantle, T^{DM} ; cf. De Paolo, 1988) may give a broad indication of the age of the main enrichment processes which may affected the mantle source(s) of Paraguayan magmas. In general, Paraguayan potassic magmas display T^{DM} comparable to those of the PAE tholeiites and higher than those of sodic magmas. T^{DM} of the potassic alkaline rocks increases from the pre-tholeiitic rocks of North Eastern Paraguay (peaks at 1.1-1.4 Ga, for $f \approx$ -0.5 to -0.7; Valle-mí, Apa Block, and Amambay), to the post-tholeiitic ASU potasssic alkaline complexes and dykes (1.7 Ga, $f \approx$ -0.4 to - 0.5; cf. Fig. 10 D and Appendix; Comin-Chiaramonti *et al.*, 1995a). The sodic alkaline rocks display Upper Proterozoic T^{DM} (0.9 Ga, Alto Paraguay; 0.6 Ga, Na-ASU; 1.0 Ga, Misiones, for $f \approx$ -0.4 to -0.5). The younger model ages parallel the Rio Paraguay lineament and characterize the sodic magmatism.

The different geochemical behaviour in the different sectors of the PAE implies also different sources. Utilizing the T^{DM} (Nd) model ages on the whole Paraná-Angola-Etendeka system (cf. Gastal *et al.*, 2005; Comin-Chiaramonti & Gomes, 2005), we observe that (1) the H-Ti flood tholeiites and dyke swarms (cf. inset of Fig. 8) from the Paraná basin, and the Early Cretaceous potassic rocks and carbonatites from Eastern Paraguay mainly range from 0.9 to 1.7 Ga, whereas in Angola and Namibia the Early Cretaceous K-alkaline rocks range from 0.4 to 0.9 Ga; (2) the low-Ti tholeiites display a major T^{DM} variation, from 0.7 to 2.4 Ga (mean 1.6 \pm 0.3) with an increase in the model ages from North to South; (3) Late Cretaceous alkaline rocks and associated carbonatites show model ages ranging from 0.6 to 1 Ga, similar to the model age shown by the Triassic to Paleogene sodic alkaline rock types along the Paraguay river. These model ages indicate that some notional distinct "metasomatic events" may have occurred during Paleoproterozoic to Neoproterozoic times as precursor to the alkaline and tholeitic magmas in the Paraná-Angola-Etendeka system (cf. Comin-Chiaramonti *et al.*, 1995, 1997, 1999, 2004; Alberti *et al.*, 1999).

The T^{DM} (Nd) model ages and mantle heterogeneity are supported in the Paraná basin also by:

- (1) Re-Os isotope systematics for the potassic rocks of kamafugitic and kimberlitic affinity (Brazil Alto Paranaíba and Lages) where the Nd model ages cover a similar age range to the Os model ages and suggests different melting depths of heterogeneous lithospheric sources (Carlson *et al.*, 1996; Araujo *et al.*, 2001).
- (2) the model of Meen *et al.* (1989; see also Castorina *et al.*, 1996): a veined lithospheric mantle (amphibole/phlogopite-carbonate-lherzolite+CO₂-fluid type III and IV veins of Meen *et al.*, 1989) of Proterozoic age may well account for the magmatism of the Paraná basin.

Pb isotopes

The available data for the alkaline-carbonatite complexes and tholeites from the Paraná-Angola-Etendeka system (PAE) plot between HIMU and EMI end-members, and subordinately DMM and EMI, as well crustal *s.l.* components (e.g. EMII; Figs. 11 and 12). To be noted that the tholeitic flood basalts from Eastern Paraguay and from Angola-Namibia, at the westernmost and easternmost sides of the PAE, respectively, delineate well different fields (cf. Fig. 12).

MAR and OIB delineate trends between the DMM and HIMU mantle components. In comparison, PAE carbonatites plot close to the EMI/DMM - HIMU mixing lines for both Pb-Sr and Pb-Nd (cf. Comin-Chiaramonti & Gomes, 2005). This observation seems to confirm the advantages of using carbonatite over silicate rocks, as indicators of mantle sources, because of their rapid ascent to shallow depths or to surface, and buffering against crustal assimilation due to the high Sr, Nd and Pb concentrations in the liquids.

GEOCHEMICAL IMPLICATIONS

The geochemical features of the Paraguay alkaline magmatism have been explained by enrichment processes (e.g. subduction: Hergt *et al.*, 1991, Maury *et al.*, 1992, or volatile-rich small-volume melts derived from the asthenosphere: McKenzie & O'Nions, 1995) occurring in a previously depleted mantle source. Comin-Chiaramonti *et al.* (1997) emphasize the lack of any geological evidence to support subduction processes in the Paraguayan region during Phanerozoic times. They suggest that the enrichment processes were related to small-volume melts in an old lithospheric mantle, possibly affected by a contribution from the previous Transamazonic to Brasiliano cycles.

Similarly, the main differences between low- and high-Ti flood tholeiites have been ascribed to different melting degrees (up to 5 % and 20 % for high- and low-Ti basalts, respectively) of a large-scale heterogeneous mantle source (Piccirillo & Melfi, 1988), possibly a veined peridotite where the distribution and frequency of the "metasomatizing" channels determine the different chemical signatures (cf. Comin-Chiaramonti & Gomes, 2005).

The Sr-Nd isotopic variations of the alkaline rocks from Eastern Paraguay (Fig. 10A) may be explained: a) by generation from distinct portions of a large- and small-scale heterogeneous lithospheric mantle source, where small-scale heterogeneity is required by the variations in the Sr_i and Nd_i ratios in each magmatic event; or b) in terms of mixing of magmas generated from an enriched mantle component (with extreme EMI signature) and a depleted mantle component (DMM- or HIMU-like components).

Le Roex & Lanyon (1998) Thompson *et al.* (1998) and Ewart *et al.* (2004) postulated that Early Cretaceous alkaline-carbonatitic and tholeitic magmatism from northwestern Namibia and Late Cretaceous alkaline and alkaline-carbonatitic magmatism from Alto Paranaíba-Serra do Mar (southern Brazil) would reflect variable contributions from the asthenospheric mantle

components related to the Tristan da Cunha and Trindade plumes. On the contrary, Comin-Chiaramonti *et al.* (1997a, 1999, 2004), Castorina *et al.* (1997), Alberti *et al.* (1999) suggested that the alkaline and alkaline-carbonatitic magmatism in the PAE originated from lithospheric mantle sources without appreciable participation of plume-derived materials.

On the basis of geochemical and geophysical data, Ernesto *et al.* (2000, 2002) proposed that the genesis of the PAE tholeites mainly reflects melting of heterogeneous subcontinental mantle reservoirs, and that the geochemical and isotopic signatures of the Walvis Ridge and Rio Grande Rise basalts may be explained by contamination by detached continental lithospheric mantle left behind during the continental break-up processes (cf. also models after Fouger and Anderson, 2005, Foulger et al., 2005, Lustrino, 2005; see detailed discussion of Anderson, 2006).

In the isotopic diagrams (cf. Figs. 11 and 12), Early Cretaceous potassic alkaline and tholeiitic magmatism from the PAE appears to be related to heterogeneous mantle sources from timeintegrated HIMU to EM components. According to Tatsumi (2000), for example, relatively low Pb/204 Pb and high 207 Pb/204 Pb compositions could be related to delamination of pyroxenite restites formed by anatexis of the initial basaltic crust in Archean-Proterozoic times. We stress that, in general, the enriched isotopic signatures of the Early Cretaceous alkaline magmatism, decreases from West (Paraguay) to East (Brazil, SE-continental margin, and Angola and Namibia) reflecting the decrease in Nd model ages for potassic rocks from Paraguay to the East. These results suggest that PAE magmatism is related both to large- and small-scale heterogeneous mantle sources. Also, the the isotopic signature of the Trindade and Abrolhos ocean islands (cf. Figs. 11 and 12) is similar to that of the alkaline-carbonatitic Early Cretaceous magmatism from Angola and Namibia, but quite different from that (EMI signature) of the Late Cretaceous-Paleogene analogue from the Alto Paranaíba (APIP), Ponta Grossa Arch, and Cabo Frio-Taiúva-Serra do Mar areas (Comin-Chiaramonti & Gomes, 2005). According to Thompson et al. (1998), the APIP would be the inland surface expression of the "dogleg" track left by the Trindade plume, but, in terms of Sr-Nd-Pb isotopes, the contribution, if any, of components related to that plume is difficult to detect.

Hawkesworth *et al.* (1986) interpreted the Etendeka (Namibia) high-TiO₂ (HTZ) tholeiitic basalts as resulting from melting of a Proterozoic lithospheric mantle, which, in the case of the Walvis Ridge (WR2 basalts, cf. Richardson *et al.*, 1982), was floating inside the oceanic asthenosphere during the opening of the South Atlantic. Alternatively, the elemental and isotopic signature of the HTZ basalts could be related to contamination of oceanic mantle by ancient subcontinental lithospheric mantle. In summary, the isotopic signature of the Early and Late Cretaceous alkaline-carbonatite complexes of the PAE reflects ancient heterogeneities preserved in the subcontinental lithospheric mantle.

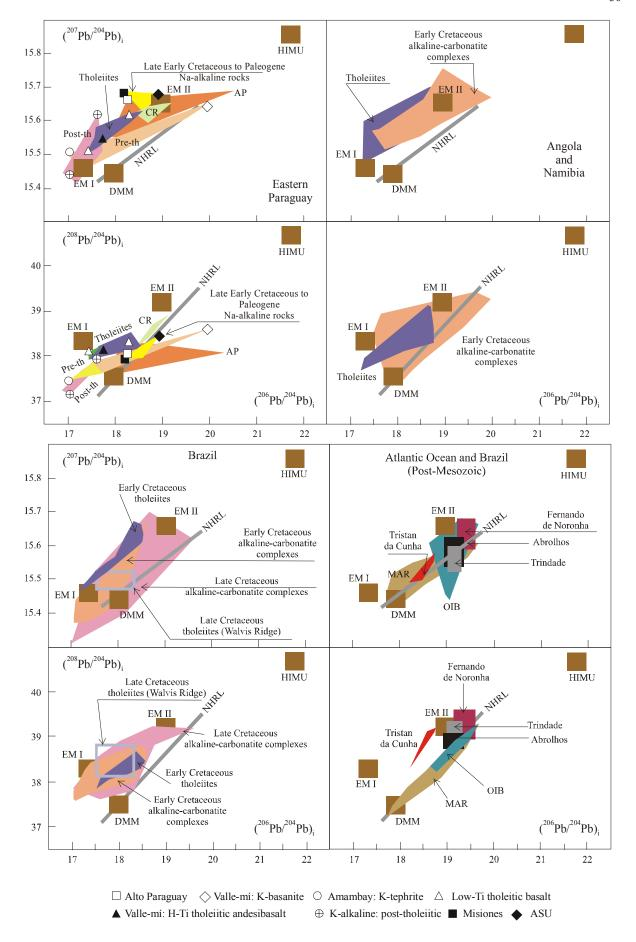


Fig. 11. $^{207}\text{Pb}/^{204}\text{Pb}$ and $^{208}\text{Pb}/^{204}\text{Pb}$ vs. $^{206}\text{Pb}/^{204}\text{Pb}$ (initial ratios) for rock types from the PAE.. NHRL (North Hemisphere Reference Line) after Hart (1984) and Hart et al., 1986, 1992; 132 Ma Geochron after Ewart et al. (2004); CR, "Central Rift" from NW Argentina after Lucassen et al. (2002). Other data source, **Eastern Paraguay**: Comin-Chiaramonti et al. (1991, 1995, 1996, 1997, 2001), Comin-Chiaramonti & Gomes (1995; 2005), Castorina et al. (1997), Marques et al. (1999).; symbols (cf. Appendix): open square, Alto Paraguay; open diamond, Valle-mí; open circle, Amambay; open and full triangles, low- and high-Ti tholeiites, respectively; crossed circles, post-tholeitic potassic rocks; full square, Misiones; full diamond, ASU sodic magmatism; Angola and Namibia: Milner & Le Roex (1996), Le Roex & Lanyon (1998), Gibson et al. (1999), Harris et al. (1999), Ewart et al. (2004, and references therein), Cooper & Reid (1998), Smithies & Marsh, 1998, Alberti et al. (1999), Kurzslaukis et al. (1999); Brazil, Lower Cretaceous: Toyoda et al. (1995), Huang et al. (1995), Walter et al. (1995), Garda et al. (1995), Marques et al. (1999), Gibson et al. (1999), Andrade et al. (1999a), Comin-Chiaramonti et al. (2002a, b; Comin-Chiaramonti & Gomes, 2005), Ruberti et al. (2002); Brazil, Upper Cretaceous: Bellieni et al. (1990), Bizzi et al. (1994, 1995), Toyoda et al. (1994), Meyer et al. (1994), Gibson et al. (1995a,b, 1997, 1999), Carlson et al. (1996), Thompson et al. (1998); Atlantic Ocean: Walvis Ridge, Richardson et al. (1982); Rio Grande Rise, Gamboa & Rabinowitz (1984); Mid Atlantic Ridge (MAR), Hamelin et al. (1984), Ito et al. (1987), Fontignie & Shilling (1997); OIB, Halliday et al. (1988; 1995); Tristan da Cunha, Le Roex (1985), Le Roex et al. (1990), Ewart et al. (2005); Trindade, Marques et al., (1999b), Siebel et al. (2000); Brazil, Paleogene: Serra do Mar, Thompson et al. (1998), Bennio et al. (2002); Abrolhos, Fodor et al. (1989); North-eastern Brazil, Fodor et al. (1998); Fernando de Noronha, Gerlach et al. (1987). DMM, HIMU, EMI and EMII are approximations of mantle end-members taken from Hart & Zindler (1989) and Hart et al. (1992). In all the diagrams the Rio Grande Rise basalts (not shown) plot in the same field as Walvis Ridge samples.

All the data indicate that they represent a thermally-eroded metasomatic SCUM (Subcontinental Upper Mantle) and/or delaminated lithospheric materials stored for long time, for example, towards the transition zone or deeper mantle (cf. Fig. 1) in Archean-Proterozoic times. In this context, considering the important differences in terms of trace elements patterns and of Sr-Nd-Pb isotopic composition, the role of the Tristan da Cunha plume claimed by Ewart *et al.* (2004) is not apparent (cf. Figs 9 to 12). Therefore, we believe, as documented by Ernesto *et al.* (1999; 2002), that the hypothesis of a mantle plume origin for PAE magmatism is not compelling, with the caveat that mantle plumes may represent thermal perturbations.

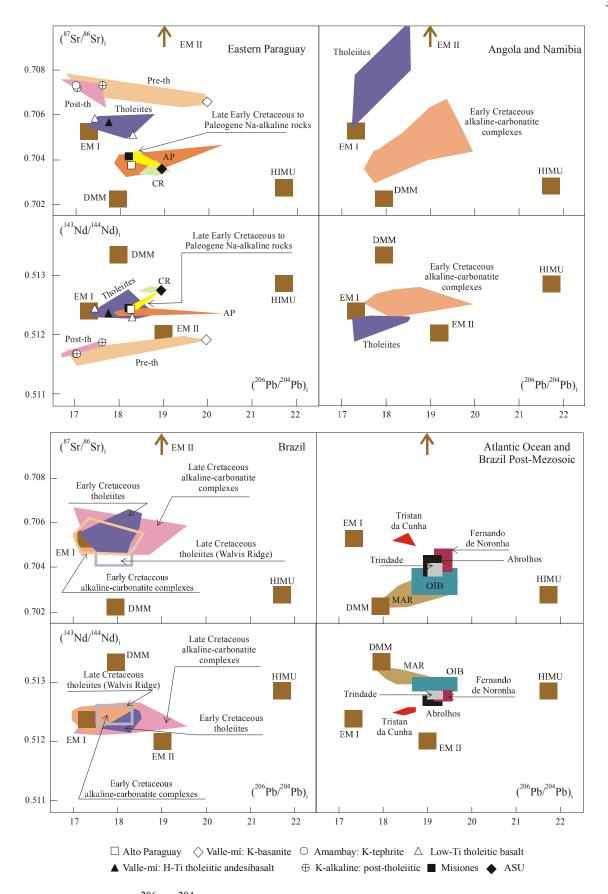


Fig. 12. Sr_i and Nd_i vs 206 Pb/ 204 Pb (initial ratios). Symbols and data source, as in Fig. 11.

GEODYNAMIC IMPLICATIONS

The geodynamic evolution of Western Gondwana in the Early Cretaceous reflects the amalgamation processes which affected the region at least back to the time of the Brasiliano cycle, both at the Atlantic and Pacific systems. The Brasiliano cycle developed between ~890 to 480 Ma in a diacronic way, creating the final arrangement of the basement of the South American platform (Brito Neves et al., 1999; Mantovani et al., 2005, and references therein). During the Lower Ordovician a mosaic of lithospheric fragment linked by several (accretionary, collisional) Neo-Proterozoic mobile belts amalgamated to form Gondwana (Unrug, 1996). After the amalgamation, the Gondwana supercontinent accumulated Paleozoic and Mesozoic sediments. Concomitantly, it continuously laterally accreted on its western borders by successive orogenic belts, in the Lower Paleozoic and in the Permian-Triassic, until the formation of Pangea (Cordani et al., 2000, 2003). The main cratonic fragments, descending from ancestors of Pangea, were reworked, such as the Amazonia, Rio Apa, Arequipa-Antofalla and Rio de La Plata cratons. Smaller ancient crustal blocks at the present-day Paraguay boundaries, were continuously reworked (Kroener & Cordani, 2003). In this context, the magmatism was driven by the relative extensional regimes derived by relative movements of the ancient blocks. For example, Alto Paraguay Middle Triassic alkaline magmatism occurred at the boundaries between the Rio Apa and Arequipa-Antofalla blocks and reveals extensional events at ~240 Ma, probably induced by counterclockwise and clockwise movements (North and South, respectively) hinged at latitude ~20° S (cf. Prezzi & Alonso, 2002).

The general geodynamic situation of Paraguay and neighbouring countries can be pictured by the present-day earthquakes typology combined with paleomagnetic and geological evidence. Earthquakes mechanisms (Berrocal & Fernandes, 1995) highlight the distribution of the earthquakes with hypocentres > 500 km and < 70 km (Fig. 13). Deep earthquakes coincide with the inferred location under Paraguay of the subducting Nazca plate (cf. Fig. 2). In particular, the depths of lithospheric earthquakes together with paleomagnetic results, delineate different rotational paths at about latitude 18-20° S, roughly corresponding to the Chaco-Pantanal basin, indicating extensional subplate tectonics at the Andean system (Randall, 1998).

Also crucial to the genesis of PAE magma types is the link with the geodynamic processes which promoted the opening of the South Atlantic. According to Nürberg & Müller (1991), seafloor spreading in the South Atlantic at PAE latitude started at ~125-127 Ma (Chron M4). North of the Walvis-Rio Grande ridges (latitude >28°), the onset of oceanic crust would be younger (~113 Ma; Chang *et al.*, 1988).

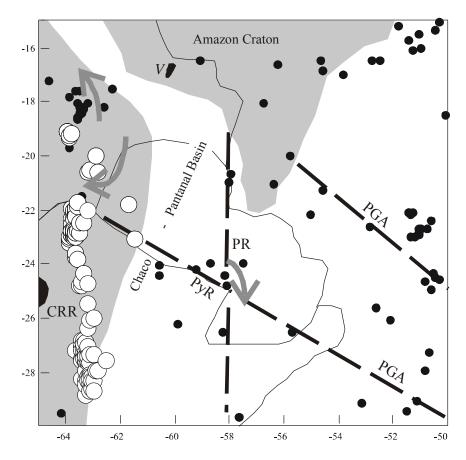


Fig. 13. Earthquakes distribution in Paraguay and neighbouring regions. Open and full circles, earthquakes hypocenters with depths > 500 and < 70 km, respectively (cf. Berrocal & Fernandes, 1995). Black lines indicate extensional lineaments: PGA, Ponta Grossa arch; PR and PyR, Paraguay and Pylcomaio lineaments, respectively. For reference Velasco (V) and Central rift (CRR) alkaline complexes, NW-Argentina (140 and 90 Ma, respectively) are also shown. The dark gray lines with arrow delineate the rotational subplate trends (after Randall, 1998 and Comin-Chiaramonti & Gomes, 1995).

The Early Cretaceous alkaline and alkaline-carbonatitic complexes are subcoeval with the main flood tholeites of the Paraná Basin and, therefore, occurred during the early stages of rifting, before the continental separation. On the other hand, the Late Cretaceous analogs emplaced during advanced stages of Africa-South America continental separation.

The origin of alkaline-carbonatitic magmatism in terms of plate tectonics is currently debated. Various models have been proposed involving deep mantle plume/hot spots (up to 16; Stefanick & Jurdy, 1984), or shallow thermal anomalies (Holbrook & Kelemen, 1993). Whatever the temperature, size, depth of origin and number of hot spots, the plume model cannot account for the worldwide occurrence of alkaline-carbonatitic magmatism (see Smith & Lewis, 1999 for a discussion). Gibson *et al.* (1999) suggested that the Late Cretaceous alkaline-carbonatitic magmatism of Lages, located more than 1000 km South of the postulated head of the Trindade plume, was induced by "impressive" southward channeling of high-temperature melts away from the thick keels of the São Francisco craton. This model does not account for occurrences of Late

Cretaceous potassic alkaline rocks from Rio Grande Arch (e.g. Piratiní), nor for the mechanical barriers formed, e.g., by the Ponta Grossa Arch and by Piquirí and Uruguay lineaments ("second order plate boundaries", i.e. intraplate boundaries in line with the Paraná Province, the Rio Grande and the Wavis Ridge> Compare. also Ponta Grossa and Moçamedes lineaments, according to Comin-Chiaramonti & Gomes, 1995. According to the interpretation of remote sensing data along the South American second-order boundary, Unternehr *et al.*, 1988, suggest important dextral displacement between the two South American domains across this boundary).

A more convincing model for the South Atlantic is that proposed by Smith & Lewis (1999). The forces acting on plates which move at differential angular velocity and the presence of volatile-rich mantle sources ("wetspots") would drive the rifting to occur parallel to the pre-existing (e.g. N-S) sutures corresponding to the "Adamastor Ocean" which separated the Rio de la Plata Craton in South America from the Kalahari and Congo cratons in southern Africa, ~580-550 Ma ago (cf. Frimmel and Fölling, 2004 for a discussion). Intraplate alkaline and alkaline-carbonatitic magmatism occurred where "second order plate boundaries" (e.g. the Alto Paranaíba, Ponta Grossa-Moçâmedes Arches, the Uruguay lineament and the Damara Belt; cf. Unternehr *et al.*, 1988) intersect the axis of major rifting, possibly related to the erosion and cycling of continental lithospheric mantle towards the ridge axis.

In southern Brazil, alkaline and alkaline-carbonatitic magmatism is concentrated in regions with positive geoid anomalies (Molina & Ussami, 1999) that may be related to dense very deep materials. Moreover, the different westward angular velocity of lithospheric fragments in the South American plate, as defined by "second order plate boundaries", as well as the different rotational trends at latitude 19-20° (cf. Fig.13), may favor decompression and melting at different times of variously metasomatized (wet-spots) portions of the lithospheric mantle with variable isotopic signatures (cf. also Turner *et al.*, 1994; Comin-Chiaramonti *et al.*, 1999). The combined presence of even small amounts of water and carbon dioxide in the upper mantle may lower the melting temperature even by some hundred degrees (see Thybo, 2006, for a discussion).

This scenario could explain the presence of Late Cretaceous to Paleogene sodic magmatism in the PAE (cf. Fig. 8), even at the longitude of Eastern Paraguay, where there is evidence for active rifting structures (Comin-Chiaramonti *et al.*, 1992, 1999). In this case, thermal perturbations may be channeled along the "second order plate boundaries", as suggested also by earthquake hypocenters in South America (cf. Fig. 13 and Berrocal & Fernandes, 1995).

CONCLUDING REMARKS

1. ⁴⁰Ar/³⁹Ar plateau ages show that distinct magmatic events took place in Eastern Paraguay since the Middle Triassic in areas strongly characterized by extensional tectonics. The first event occurred during the Anisian (Middle Triassic) and was of sodic affinity. After a magmatic hiatus

of about 100 Ma, during the Early Cretaceous, potassic alkaline magmatism pre- and post-dated the emission of the Paraná Basin flood tholeiites. Since the late Early Cretaceous to Paleogene, only sodic magmatism has occurred in Paraguay. The Sr-Nd-Pb isotopic data indicate two main mantle components could have been involved in the Cretaceous to Paleogene magmatism in Eastern Paraguay: an extreme and heterogeneous EMI component which is prevalent in the Cretaceous K-alkaline magmatism, and a depleted component, which appears important in the sodic magmatism in the Middle Triassic, late Early Cretaceous and Paleogene.

- 2. The potassic rocks form a compositional continuum from moderately to strongly potassic and from alkali basalt/basanite to trachyte/phonolite. The sodic rocks include mainly ankaratrites, nephelinites and phonolites.
- 3. The potassic suites (pre- and post tholeiitic) are characterized by strongly fractionated REE "Ta-Nb-Ti anomalies". In contrast, slight positive anomalies for Ta and Nb are observed in the sodic rock.
- 5. Sr-Nd isotope data confirm the distinction of the potassic rocks, enriched in ⁸⁷Sr/⁸⁶Sr and low in ¹⁴³Nd/¹⁴⁴Nd, from the sodic rocks, close to BE and transitional to the Paraná flood tholeiites. Crustal contamination does not appear to have been significant in the generation of the rocks investigated.
- 6. The Pb-Sr-Nd isotopic systematics show that the Early Cretaceous alkaline magmatism from the PAE appears to be related to heterogeneous mantle sources spanning DM to HIMU and to time-integrated enriched mantle components. This alkaline magmatism mimics, in terms of isotopic compositions, the coeval flood tholeites. The enriched isotopic signatures of the Early Cretaceous alkaline magmatism decreases from West (Paraguay) to East (Brazil, SE-continental margin, and Angola and Namibia). A similar decreasing isotopic shift is also observed for the age of the magmatism, in Paraguay and Brazil, i.e. Lower- Late Cretaceous to Paleogene. These results suggest that PAE magmatism is related both to large- and small-scale heterogeneities in the source mantle.
- 7. The source of potassic rocks is constrained by high LILE, LREE, Th, U and K, relative to the composition of the primitive mantle.
- 8. The close association of potassic and sodic rock suites in Eastern Paraguay demands that their parental magmas derived from small subcontinental mantle masses, vertically and laterally heterogeneous in composition and variously enriched in incompatible elements. Significant H-O-C and F are also expected in the mantle source from the occurrence of related carbonatites. These considerations may be extended to the whole Paraná Angola Etendeka system.
- 9. Any hypothesis involving mantle plume activity (Tristan da Cunha, TC, plume) at the margin of the Paraná Basin is constrained by distinct lithospheric mantle characteristics and by paleomagnetic results (see Ernesto et al., 2002). The latter authors demonstrate by paleomagnetic reconstruction: A) Paraná-TC system, assuming this hot-spot is a fixed point in the mantle,

indicates that the TC plume was located ~800 km south of the Paraná Magmatic Province (PMP). Therefore, plume mobility would be required in order to maintain the PMP-TC relationships. B) Assuming that TC was located in the northern portion of the PMP (~20° from the present TC position), the plume migrated southward from 133-132 Ma (main volcanic phase in the area) to 80 Ma at a rate of ~40mm/yr. From 80 Ma to present the plume remained virtually fixed, leaving a track compatible with the African plate movement. Notably, the southward migration of the plume is in opposition to the northward migration of the main Paraná magmatic phases (133 Ma in the south, and 132 Ma in the North). C) Regional thermal anomalies in the deep mantle, mapped by geoid and seismic tomography data, offer an alternative non-plume-related heat source for the generation of intracontinental magmatic provinces.

This does not preclude that thermal perturbations from the asthenosphere may have triggered magmatic activity in the lithospheric mantle in the Eastern Paraguay.

- 10. It is proposed that variously isotopically enriched sources implied by the potassic magmas derived from a depleted lithospheric mantle, pervasively invaded by IE-C-H rich fluids. These are expected to have promoted crystallization of K-rich phases (e.g. phlogopite) in a pristine peridotite, where they developed a veined network variously enriched in LILE and LREE under various redox conditions. The newly formed veins ("enriched component") and peridotite matrix ("depleted component") underwent different isotopic evolutions with the time, depending on their parent/daughter ratio (cf. Comin-Chiaramonti *et al.*, 1995). This model may be extended to the Paraná flood tholeites and to high- and low-Ti potassic magmatism from southeastern Brazil, Angola and Namibia.
- 11. Isotopically distinct magmas were generated following two main "enrichment" events of the subcontinental upper mantle estimated at 2.0-1.4 Ma and 1.0-0.5 Ga (Comin-Chiaramonti *et al.*, 1997, 1999). This would have preserved isotopic heterogeneities over a long period of time, pointing to a non-convective lithospheric mantle beneath different cratons or intercratonic regions.
- 12. The occurrence of sodic and potassic magmatism in the Paraná Basin implies appropriate lithospheric sources to generate also the flood tholeites. Therefore, any hypothesis of an asthenospheric plume origin is not required, with the caveat that it might provide a thermal perturbation and/or a decompressional environment, and possible sources of Precambrian plume melts to contaminate the lithosphere.
- 13. The over-simplified model of mantle plumes is not satisfactory for explaining most continental flood basalts and recurrent intraplate alkaline magmatism, and therefore, following Ernesto *et al.* (2002), alternative thermal sources may be found in the mantle with no implication of material transfer from the core or lower mantle to the lithosphere. Besides the indications from geoid anomalies, the existence of long lived thermal or compositional anomalies in the mantle have already been demonstrated by velocity distribution models based on seismic tomography,

using both P- and S-waves (e.g. Zhang & Tanimoto, 1993; Li & Romanonicz, 1996; Van der Hilst et al., 1997; Liu et al., 2003).

On the whole, the geochemical results combined with the new ⁴⁰Ar/³⁹Ar ages for the magmatic events in Eastern Paraguay indicate that any model proposed for the evolution of the PAE in terms of HIMU and EM end-members must be consistent with the following constraints: (a) HIMU and EMI-II are not restricted to the oceanic environment; (b) end-members are variously associated in space as a function of various protoliths; (c) mantle regions with HIMU and EMI isotope characteristics are capable of generating melts that can lead to the formation of a wide variety of silicate rocks, including melts enriched in CO₂ (cf. Bell, 1998); (d) the sodic alkaline rock types are systematically grouped together in fields well distinct in comparison with the potassic alkaline fields in Paraguay, but fitting the fields of potassic alkaline-carbonatite rocks from Angola-Namibia; e) even Na-alkaline rock types from the "Central Rift" of the sub-Andean system (Lucassen *et al.*, 2002) fit the Triassic to Paleocene analogues from Eastern Paraguay.

ACKNOWLEDGMENTS

The authors thank the Brazilian Agency FAPESP, Proc. 97/01210-4 and 01/10714-3, for financial support. Technical support by T. Becker (Berkeley) and by USA (NSF) agency is also kindly acknowledged. Highly constructive reviews from K. Bell (who has reservations about most of the ideas presented in this paper), A. Baksi, G. Foulger and D. Jurdy are kindly acknowledged.

REFERENCES

- Alberti, A., Castorina, F., Censi, P., Comin-Chiaramonti, P. and Gomes, C.B., 1999, Geochemical characteristics of Cretaceous carbonatites from Angola. *Journal of African Earth Sciences* 29, 735-759.
- Almeida, F.F.M., 1983, Relações tectônicas das rochas alcalinas mesozoicas da região meridional da plataforma Sul-Americana. *Revista Brasileira de Geociæencias* 13, 139-158.
- Amaral, G., Bushee, J., Cordani, U.G. and Reynolds, J.H., 1967, Potassium-argon ages of alkaline rocks from Southern Brazil. *Geochimica and Cosmochimica Acta* 31, 117-142.
- Anderson, D.L., 2003, Editorial in Astronomy and Geophysic 44, 10-11.
- Anderson, D.L., 2006, Speculations on the nature and cause of mantle heterogeneity. *Tectonophysics* 416, 7-22.
- Andrade, F.R.D., Möller, P. and Höhndorf, A., 1999, The effect of hydrothermal alteration on the Sr and Nd isotopic signatures of the Barra do Itapirapuã carbonatite, southern Brazil. *Journal of Geology* 107, 177-191.
- Araujo A. L. N., Carlson, R.W., Gaspar, J.C. and Bizzi, L.A., 2001, Petrology of kamafugites and kimberlites fro the Alto Paranaíba alkaline province, Minnas Gerais, Brazil. *Contributions to Mineralogy and Petrology* 142, 163-177.
- Arndt, N.T. and Goldstein, L.S., 1987, Use and abuse of crust-formation ages. *Geology* 15, 893-895.
- Bell, K., 1998, Radiogenic isotope constraints on relationships between carbonatites and associated silicate rocks-a brief review. *Journal of Petrology* 39, 99-102.
- Bell, K. and Blenkinsop, J., 1989, Neodymium and strontium isotope geochemistry of carbonatites, in Bell, K. ed. *Carbonatites, genesis and evolution*, pp. 278-300.
- Bellieni, G., Comin-Chiaramonti, P., Marques, L.S., Martinez L.A., Melfi, A.J., Nardy, A.J.R. and Piccirillo, E.M., 1986, Continental flood basalts from the central-western regions of the Paraná plateau (Paraguay and Argentina): Petrology and petrogenetic aspects. *Neues Jahrbuch. Mineralogische Abandlungen.* 154, 111-139.
- Bellieni, G., Montes-Lauar, C.R., De Min, A., Piccirillo, E.M., Cavazzini, G., Melfi A.J. and Pacca, I.G., 1990, Early and Late Cretaceous magmatism from São Sebastião island (SE-Brazil): geochemistry and petrology. *Geochimica Brasiliensis* 4, 59-83.
- Bennio, L., Brotzu, P., Gomes, C.B., D'Antonio, M., Lustrino, M., Melluso, L., Morbidelli, L. and Ruberti, E., 2002, Petrological, geochemical and Sr-Nd isotopic features of Eocene alkaline rocks of the Cabo Frio Peninsula (southern Brazil): evidence of several magma series. *Periodico di Mineralogia* 71,137-158.
- Berrocal, J. and Fernandes, C., 1995, Seismicity in Paraguay and neighbouring regions, in Comin-Chiaramonti, P., and Gomes, C.B. eds. *Alkaline magmatism in Central-Eastern Paraguay, Relationships with coeval magmatism in Brazil*. Edusp-Fapesp, São Paulo, Brazil, p. 57-66.
- Bitschene, P.R., 1987, Mesozoischer und Kanozoischer anorogener magmatismus in Ostparaguay: arbeiten zur geologie und petrologie zweier Alkaliprovinzen. Ph.D; Dissertation, Heidelberg University, 317 p. (Unpublished).
- Bizzi, L.A., de Witt, M.J., Smith, C.B., McDonald, I. and Armstrong, R.A., 1995, Heterogeneous enriched mantle materials and Dupal-type magmatism along SW margin of the São Francisco craton, Brazil. *Journal of Geodynamics* 20, 469-491.
- Bizzi, L.A., Smith, B.C., De Wit, M.J., Macdonald, I. and Armstrong, R.A., 1994, Isotope characteristics of the lithospheric mantle underlying the SW São Francisco craton margin, Brazil, in *International Symposium on the Physics and Chemistry of the Upper Mantle. Invited Lectures*, São Paulo pp. 227-256.

- Brito Neves, B. B., Costa Campos Neto, M. and Fuck, R.A., 1999, From Rodinia to Western Gondwana: an approach to the Brasiliano-Pan African cycle and orogenic collage. *Episodes* 22, 155-166.
- Carlson, R.W., Esperança, S. and Svisero, D.P., 1996. Chemical and Os isotopic study of Cretaceous potassic rocks from southern Brazil. *Contributions to Mineralogy and Petrology* 125, 393-405.
- Castorina, F., Censi, P., Barbieri, M., Comin-Chiaramonti, P., Cundari, A., Gomes, C.B. and Pardini, G., 1996, Carbonatites from Eastern Paraguay: a comparison with coeval carbonatites from Brazil and Angola, in Comin-Chiaramonti, P. and Gomes, C.B. eds. *Alkaline magmatism in Central-Eastern Paraguay. Relationships with coeval magmatism in Brazil.* Edusp-Fapesp, São Paulo, Brazil, pp. 231-248...
- Castorina, F., Censi, P., Comin-Chiaramonti, P., Gomes, C.B., Piccirillo, E.M., Alcover Neto, A., Almeida R.T., Speziale, S. and Toledo, M.C., 1997, Geochemistry of carbonatites from Eastern Paraguay and genetic relationships with potassic magmatism: C, O, Sr and Nd isotopes. *Mineralogy and Petrology* 61, 237-260.
- Censi, P., Comin-Chiaramonti, P., Demarchi, G., Longinelli, A. and Orué, D., 1989, Geochemistry and C-O isotopes of the Chiriguelo carbonatite, northeastern Paraguay. *Journal of South American Earth Sciences* 3, 295-303.
- Chang, H.K., Kowsmann, R.O. and de Figuereido, A.M.F., 1988, New concept on the development of east Brazilian margin basins. *Episodes* 11, 194-102.
- Comin-Chiaramonti P. (1979). On the K-Ca feldspars. *Neues Jahrbuch. Mineralogische Monatsheft.* H11, 495-497.
- Comin-Chiaramonti, P., Castorina, F., Cundari, A., Petrini, R. and Gomes, C.B., 1995a, Dykes and sills from Eastern Paraguay: Sr and Nd isotope systematics, in Baer, G. and Heimann, A. eds. *Physics and Chemistry of Dykes*. Rotterdam: Balkema, pp. 267-278.
- Comin-Chiaramonti, P., Civetta, L., Petrini, R., Piccirillo, E.M., Bellieni, G., Censi, P., Bitschene, P., Demarchi, G., De Min, A., Gomes, C.B., Castillo, A.M.C. and Velazquez, J.C., 1991, Paleogene nephelinitic magmatism in Eastern Paraguay: petrology, Sr-Nd isotopes and genetic relationships with associated spinel-peridotite xenoliths. *European Journal of Mineralogy* 3, 507-525.
- Comin-Chiaramonti, P., Cundari, A., DeGraff, J.M., Gomes, C.B. and Piccirillo, E.M., 1999, Early Cretaceous-Paleogene magmatism in Eastern Paraguay (western Paraná basin): geological, geophysical and geochemical relationships. *Journal of Geodynamics* 28, 375-391.
- Comin-Chiaramonti, P., Cundari, A., DeMin, A., Gomes, C.B. and Piccirillo, E.M., 1995b, Potassic magmatism from central-Eastern Paraguay: petrogenesis anf geodynamic inferences, in Comin-Chiaramonti, P. and Gomes, C.B. eds. *Alkaline magmatism in Central-Eastern Paraguay, Relationships with coeval magmatism in Brazil.* São Paulo, Edusp-Fapesp, São Paulo, Brazil, p. 207-222.
- Comin-Chiaramonti, P., Gomes, C.B., Piccirillo, E.M. and Rivalenti, G., 1983, High-TiO2 basaltic dykes in the coastline of São Paulo and Rio de Janeiro States (Brazil). *Neues Jahrbuch. Mineralogische Abandlungen* 146, 133-150.
- Comin-Chiaramonti, P., Cundari, A., Piccirillo, E.M., Gomes, C.B., Castorina, F., Censi, P., Demin A., Marzoli, A., Speziale, S. and Velázquez, V.F., 1997, Potassic and sodic igneous rocks from Eastern Paraguay: their origin from the lithospheric mantle and genetic relationships with the associated Paraná flood tholeites. *Journal of Petrology* 38, 495-528.
- Comin-Chiaramonti, P., DeGraff, J.M., Hegarty, K. and Petrini, R., 1996, Geological, geophysical and geochemical constraints on the Mesozoic-Paleogene magmatism in Eastern Paraguay. *DICAMP, Quaderni di Mineralogia, Petrografia e Geochimica Applicate* 11, 1-19.

- Comin-Chiaramonti P., Ernesto M., Velázquez V.F. and Gomes C.B., 2004, Plumes beneath the Paraná Basin, Eastern Paraguay: fact or fiction? www.MantlePlumes.org/parana.html, p 1-14.
- Comin-Chiaramonti, P. and Gomes, C.B. eds., 1995, Alkaline magmatism in Central-Eastern Paraguay, relationships with coeval magmatism in Brazil. São Paulo, Edusp-Fapesp, São Paulo, Brazil, 464pp.
- Comin-Chiaramonti, P., and Gomes, C.B. eds., 2005, *Mesozoic to Cenozoic alkaline magmatism in the Brazilian Platform*. Edusp-Fapesp, São Paulo, Brazil, 752pp.
- Comin-Chiaramonti, P., Gomes, C.B., Castorina, F., Censi P., Antonini, P., Furtado, S., Ruberti, E. and Scheibe, L.F., 2002, Anitápolis and Lages alkaline-carbonatite complexes, Santa Catarina State, Brazil: geochemistry and geodynamic implications. *Revista Brasileira de Geociências* 32, 639-653.
- Comin-Chiaramonti, P., Gomes, C.B., Censi, P., Gasparon M. and Velazquez, V.F., 2005a, Alkaline complexes from the Alto Paraguay Province at the border of Brazil (Mato Grosso do Sul State) and Paraguay, in Comin-Chiaramonti P. and Gomes, C.B. eds. *Mesozoic to Cenozoic Alkaline Magmatism in the Brazilian Platform*, Edusp-Fapesp, São Paulo, Brazil, 71-148.
- Comin-Chiaramonti P., Gomes C.B. and Velázquez V.F., 2000, The Mesoproterozoic rhyolite occurrences of Fuerte Olimpo and Fuerte San Carlos, northern Paraguay. *Revista Brasileira de Geociências* 30, 785-788.
- Comin-Chiaramonti, P., Gomes, C.B., Velazquez, V.F., Censi, P., Antonini, P., Comin-Chiaramonti F. and Punturo, R., 2005b, Alkaline complexes from southeastern Bolivia, in Comin-Chiaramonti P. and Gomes, C.B. eds. *Mesozoic to Cenozoic Alkaline Magmatism in the Brazilian Platform*, Edusp-Fapesp, São Paulo, Brazil, 159-212.
- Comin-Chiaramonti, P., Gomes, C.B., Petrini, R., De Min, A., Velázquez, V.F. and Orué, D., 1992, A new area of alkaline rocks in Eastern Paraguay. *Revista Brasileira de Geociências* 22, 500-506.
- Comin-Chiaramonti P., Meriani S., Mosca R and Sinigoi S., 1979, On the occurrence of analcime in the north-eastern Azerbaijan volcanics (north-western Iran). *Lithos*, 12, 187-198.
- Comin-Chiaramonti, P., Princivalle, F., Girardi, V.A.A., Gomes, C.B., Laurora, A. and Zanetti F., 2001, Mantle xenoliths from Nemby, Eastern Paraguay: O-Sr-Nd isotopes, trace elements and crystal chemistry of hosted clinopyroxenes. *Periodico di Mineralogia* 70, 205-230.
- Comte, D. and Hasui, Y., 1971, Geochronology of Eastern Paraguay by the Potassium-Argon method. *Revista Brasileira de Geociências* 1, 33-43.
- Condie, K.C., 2005, High field strength element ratios in Archean basalts: a window to evolving sources of mantle plumes? *Lithos* 79, 491-504.
- Cooper, A.F. and Reid, D.L, 1998, Nepheline sövites as parental magmas in carbonatite complexes: evidence from Dicker Willem, soutwest Namibia. *Journal of Petrology* 39, 2123-2136.
- Cordani, U.G., Brito Neves, B.B., D'Agrella, M.S. and Trindade, R.I.F., 2003, From Rodinia to Gondwana: a review of the available evidence from South America. *Gondwana Research* 6, 275-283.
- Cordani, U.G., Sato, K., Teixeira, W., Tassinari, C.C.G. and Basei, M.A.S., 2000, Crustal evolution of the South American platform, in Cordani U.G., Milani, E.J., Thomaz Filho, A.A. and Campos, D.A. *Tectonic Evolution of South America*. 31st International Geological Congress, Rio de Janeiro, pp. 19-40.
- Cristiani, C., Matteini, M., Mazzuoli, R., Omarini, R. and Villa, I.M., 2005, Petrology of Late Jurassic Early Cretaceous Tusaquillas and Abra Laite-Aguilar plutonic complexes (Central Andes, 23°05'S 66°05'W): a comparison with rift-related magmatism of NW Argentina and

- E Bolivia, in Comin-Chiaramonti P. and Gomes, C.B. eds. *Mesozoic to Cenozoic Alkaline Magmatism in the Brazilian Platform*, Edusp-Fapesp, São Paulo, Brazil, 213-240.
- DePaolo, D.J., 1988, Neodymium isotope geochemistry. An Introduction. *Mineral and Rocks* 20, 1-87.
- Eby, N.G. and Mariano, A.N., 1992, Geology and geochronology of carbonatites and associated alkaline rocks peripheral to the Paraná Basin, Brazil-Paraguay. *Journal of South American Earth Sciences* 6, 207-216.
- Erlank, A.J., Marsh, J.S., Duncan, A.R., Miller, R.McG., Hawkesworth, C.J. Betton, P.J. and Rex, D.C., 1984, Geochemistry and petrogenesis of the Etendeka volcanic rocks from South West Africa/Namibia. *Special Publication, Geological Society of South Africa* 13, 195-245.
- Ernesto, M., Marques, L.M., Piccirillo, E.M., Comin-Chiaramonti, P. and Bellieni, G., 2000, Paraná-Tristan da Cunha system: plume mobility and petrogenetic implications. *31 IGC, Rio de Janeiro*, Extended Abstracts.
- Ernesto, M., Marques, L.M., Piccirillo, E.M., Molina, E., Ussami, N., Comin-Chiaramonti, P. and Bellieni, G., 2002, Paraná Magmatic Province Tristan da Cunha plume system: fixed versus mobile plume, petrogenetic considerations and alternative heat sources. *Journal of Volcanology and Geothermal Researches* 118, 15-36.
- Ernesto, M., Raposo, M.I.B., Marques, L.S., Renne, P.R., Diogo, L.A. and DeMin, A., 1999, Paleomagnetism, geochemistry, Ar- Ar geochronology of the North-eastern Paraná magmatic province: tectonic implications. *Journal of Geodynamics* 28, 321-340.
- Ewart, A., Marsh, J.S., Milner, S.C., Duncan, A.R., Kamber, B.S. and Armostrong, R.A., 2004, Petrology and geochemistry of Early Cretaceous bimodal continental flood volcanism of the NW Etendeka, Namibia. Part 1: introduction, mafic lavas and re-evaluation of mantle source components. *Journal of Petrology* 45, 59-105.
- Faure, G., 1986,. Principles of isotope geology. John Wiley and Sons, New York, 589 p.
- Fisseha S., Ussami, N., Padilha, A.L. and Vitorello, I., 2006, Crustal structures of Paraguay Belt from gravity and MT data: a Cambrian suture in western Gondwanaland? *Tectonics*, submitted.
- Fitton, J.C., Saunders, A.D., Norry, M.J., Hardarson, B.S. and Taylor, R.N., 1997, Thermal and chemical structure of the Iceland plume. *Earth and Planetary Science Letters* 153, 197-208.
- Fitton, J.C, 2007, The OIB Paradox, in Foulger G.R. and Jurdy, D.M., eds;, Plates, Plumes, and Planetary Processes, Special Paper, ###, Geological Society of America.
- Fodor, R.V., Mukasa, S.B., Gomes, C.B. and Cordani, U.G., 1989, Ti-rich Eocene basaltic rock, Abrolhos plattform, offshore Brazil, 18°S: petrology with respect to South Atlantic magmatism. *Journal of Petrology* 30, 763-786.
- Fodor, R.V., Mukasa, S.B. and Sial, A.N., 1998, Isotopic and trace-element indications of lithospheric and asthenospheric components in Paleogene alkalic basalts, northeastern Brazil. *Lithos* 43, 197-217.
- Fontignie, D. and Schilling, J.G, 1996, Mantle heterogeneities beneath the South Atlantic: a Nd-Sr-Pb isotope study along the Mid-Atlantic Ridge (3°S-46°S). *Earth Planetary Science Letters* 146, 259-272.
- Foulger, G.R. and Anderson D.L., 2005, A cool model for the Iceland hotspot. *Journal of Volcanology and Geothermal Researches* 141, 1-22.
- Foulger, G.R., Natland, J.H. and Anderson D.L., 2005, Genesis of the Iceland melt anomaly by plate tectonic processes, in Foulger, G.R., Natland, J.H., Presnall D.C. and Anderson D.L. eds., Plate, Plumes, and Paradigms: Geological Society of America Special Paper 595-625.

- Frimmel, H.E. and Fölling, P.G., 2004, Late Vendian closure of the Adamastor Ocean: timing of tectonic inversion and syn-orogenic sedimentation in the Gariep Basin, *Gondwana Research* 7, 685-699.
- Fulfaro, V.J., 1995, Geology of Eastern Paraguay, in Comin-Chiaramonti, P. and Gomes, C.B. eds. *Alkaline Magmatism in Central-Eastern Paraguay. Relationships with Coeval Magmatism in Brazil.* Edusp-Fapesp, São Paulo, Brazil, pp. 17-30.
- Gamboa, L.A.P. and Rabinowitz, P.D., 1984, The evolution of the Rio Grande Rise in Southwest Atlantic. *Marine Geology* 58, 35-58.
- Garda G.M., Schorscher, H.D., Esperança, S. and Carlson, R.W., 1995, The petrology and geochemistry of coastal dikes from São Paulo State, Brazil: implications for variable lithospheric contributions to alkaline magmas from the western margin of the South Atlantic. *Anais da Academía brasileira de Ciências* 67, 191-216.
- Gastal, M.P., Lafon, J.M., Hartmann, L.A. and Koester, E., 2005, Sm-Nd isotopic investigation of Neoproterozoic and Cretaceous igneous rocks from southern Brazil: a study of magmatic processes. *Lithos* 82, 345-377.
- Gerlach, D.C., Stormer, J.C. and Mueller, P.A., 1987, Isotope geochemistry of Fernando de Noronha. *Earth and Planetary Science Letters* 85, 129-144.
- Gibson, S.A., Thompson, R.N., Dickin, A.P. and Leonardos, O.H., 1995a, High-Ti and Low-Ti mafic potassic magmas: key to plume-lithosphere interactions and continental flood-basalt genesis. *Earth and Planetary Science Letters* 136, 149-165.
- Gibson, S.A., Thompson, R.N., Leonardos, O.H., Dickin, A.P. and Mitchell, J.G., 1995b, The Late Cretaceous impact of the Trindade mantle plume; evidence from large-volume, mafic, potassic magmatism in SE Brazil. *Journal of Petrology* 36, 189-229.
- Gibson, S.A., Thompson, R.N., Leonardos, O.H., Dickin, A.P. and Mitchell, J.G., 1999, The limited extent of plume-lithosphere interactions during continental flood-basalt genesis: geochemical evidence from Cretaceous magmatism in southern Brazil. *Contributions to Mineralogy and Petrology* 137, 147-169.
- Gibson, S.A., Thompson, R.N., Weska, R.K., Dickin, A.P. and Leonardos, 1997, Late-Cretaceous rift-related upwelling and melting of the Trindade starting mantle plume head beneath western Brazil. *Contributions to Mineralogy and Petrology* 126, 303-314.
- Gomes, C.B., Laurenzi, M.A., Censi, P., De Min, A., Velázquez V.F. and Comin-Chiaramonti, P., 1995, Alkaline magmatism from northern Paraguay (Alto Paraguay): a Permo-Triassic Province, in Comin-Chiaramonti P. and Gomes, C.B. eds. *Mesozoic to Cenozoic Alkaline Magmatism in the Brazilian Platform*, Edusp-Fapesp, São Paulo, Brazil, pp. 223-230.
- Gradstein, F.M., Ogg, J.G., Smith, A.G., Bleeker, W. and Lourens, L.J., 2004, A new geologic time scale with special reference to Precambrian and Neogene. *Episodes* 27, 83-100.
- Gudmundsson, O. and Sambridge, M., 1998, A regionalized upper mantle (RUM) seismic model. *Journal of Geophysical Research* 103, B7121-7136.
- Halliday, A.N., Dickin, A.P., Fallick, A.E. and Fitton, J.G., 1988, Mantle dynamics: a Nd, Sr, Pb and O isotopic study of the Cameroon Line volcanic chain. *Journal of Petrology* 29, 181-211.
- Halliday, A.N., Lee, D.C., Tommasini, S., Davies, G.R., Paslick, C.R., Fitton, G.J. and James, D.E., 1995, Incompatible trace elements in OIB and MORB and source enrichment in the suboceanic mantle. *Earth and Planetary Science Letters* 133, 379-395.
- Hamelin, B., Dupré, B. and Allègre, C.J., 1984, Lead-strontium isotopic variations alongt the East Pacific Rise and Mid-Atlantic Ridge: a comparative study. *Earth and Planetary Science Letters* 67, 340-350.
- Harris, C., Marsh, J.S. and Milner, S.C., 1999, Petrology of the alkaline core of the Messum igneous complex, Namibia: evidence for the progressively decreasing effect of crustal contamination. *Journal of Petrology* 40, 1377-1397.

- Hart, S.R., Hauri, E.H., Oschmann, L.A. and Withehead, J.A., 1992, Mantle plumes and entrainement: isotopic evidence. *Science* 256, 517-520.
- Hart, S.R., 1984, A large-scale isotope anomaly in the southern hemisphere. *Nature* 309, 753-757.
- Hart, S.R., Gerlach, D.C. and White, W.M., 1986, A possible new Sr-Nd-Pb mantle array and consequences for mantle mixing. *Geochimica et Cosmochimica Acta* 50, 1551-1557.
- Hart, S.R., Hauri, E.H., Oschmann, L.A. and Whithehead, J.A., 1992, Mantle plumes and entrainment: isotopic evidence. *Science* 256, 517-520.
- Hart, S.R. and Zindler, A., 1989, Constraints on the nature and the development of chemical heterogeneities in the mantle, in Peltier, W.R., ed. *Mantle Convection Plate Tectonics and Global Dynamics*. New York, Gordon and Breach Sciences Publishers, pp. 261-388.
- Hawkesworth, C.J., Gallagher, K., Kirstein, L., Mantovani, M.S.M., Peate, D.W. and Turner, S.P., 2000, Tectonic controls on magmatism associated with continental break-up: an example from the Paraná-Etendeka Province. *Earth and Planetary Science Letters* 179, 335-349.
- Hawkesworth, C.J., Kelley, S., Turner, S.P., Le Roex, A. and Storey B., 1999, Mantle processes during Gondwana break-up and dispersal. *Journal of African Earth Sciences* 28, 239-261.
- Hawkesworth, C.J., Mantovani, M.S.M., Taylor, P.N. and Palacz, Z., 1986, Evidence from the Paraná of south Brazil for a continental contribution to Dupal basalts. *Nature* 322, 356-359.
- Hegarty, K.A., Duddy, I.R. and Green, P.F., 1995, The thermal history in around the Paraná Basin using apatite track analysis: implications for hydrocarbon occurrences and basin formation, in: Comin-Chiaramonti, P. and Gomes, C.B. eds *Alkaline magmatism in Paraguay and relationships with coeval magmatism in Brazil*. Edusp-Fapesp, São Paulo, Brazil, pp.41-50
- Hergt, J.M., Peate, D.W. and Hawkesworth, C.J., 1991, The petrogenesis of Mesozoic Gondwana low-Ti flood basalts. *Earth and Planetary Science Letters* 105, 134-148.
- Holbrook, W.S. and Kelemen, P.B., 1993, Large igneous province on the US Atlantic margin and implications for magmatism during continental breack-up. *Nature* 364, 433-436.
- Huang, H-M., Hawkesworth, C.J., Van Calsteren, P. and Mcdermott, F., 1995, Geochemical characteristics and origin of the Jacupiranga carbonatites, Brazil. *Chemical Geology* 119, 79-99.
- Iacumin, M., De Min, A., Piccirillo, E.M. and Bellieni, G., 2003, Source mantle heterogeneity and its role in the genesis of Late Archean Proterozoic (2.7 1.0 Ga) and Mesozoic (200 and 130 Ma) tholeitic magmatism in the South American Platform. *Earth-Science Reviews* 62, 365-397.
- Ito, E., White, W.M. and Göpel, C., 1987, The O, Sr, Nd and Pb isotope geochemistry of MORB. *Chemical Geology* 62, 157-176.
- Jezek, P., Wilner, A.P., Aceñolaza, F.G. and Miller, H., 1985, The Pungoviscana trough, a large basin of Late Precambrian to Early Cambrian age on the Pacific edge of the Brazilian shield. *Geologische Rundschau* 74, 573-584.
- Kanzler, A., 1987, The southern Precambrian in Paraguay. Geological inventory and age relation. *Zentralblatt Geologische und Paläontologische* 1, 7/8, 753-765.
- Kirstein, L.A., Kelley, S., Hawkesworth, C., Turner, S., Mantovani, M. and Wijbrans, J., 2001, Protracted felsic magmatic activity associated with the opening of the South Atlantic. *Journal of the Geological Society, London* 158, 583-592.
- Kröner, A. and Cordani, U.G., 2003, African, southern India and South American cratons were not part of the Rondinia supercontinent: evidence for field relationships and geocronology. *Tectonophysics* 375, 325-352.

- Kurszlaukis, S., Franz, L. and Brey, G.P., 1999, The Blue Hill intrusive complex in southern Namibia: relationships between carbonatites and monticellite picrites. *Chemical Geology* 160, 1-18.
- Laux, J.H., Pimentel M.M., Dantas, E.L., Armstrong, R. and Junges, S.L., 2005, Two Neoproterozoic crustal accretion events in the Brasilia belt, central Brazil. *Journal of South American Earth Sciences* 18, 183-198.
- Le Roex, A.P., 1985, Geochemistry, mineralogy and magmatic evolution of the basaltic and trachytic lavas from Gough Island, South Atlantic. *Journal of Petrology* 26, 149-186.
- LeRoex, A.P., Cliff, R.A. and Adair, B.J.J., 1990, Tristan da Cunha, South Atlantic: geochemistry and petrogenesis of a basanite-phonolite lava series. *Journal of Petrology* 31, 779-812.
- Le Roex, A.P. and Lanyon, R., 1998, Isotope and trace element geochemistry of Cretaceous Damaraland lamprophyres and carbonatites, northwestern Namibia: evidence for plume-lithosphere interaction. *Journal of Petrology* 39, 1117-1146.
- Li, X.D. and Romanonicz, B., 1996, Global mantle shear velocity model developed using nonlinear asymptotic coupling theory. *Journal of Geophysical Research* 101, 22245-22272.
- Liu, H.K., Gao, S.S., Silver, P.G. and Zhang, Y., 2003, Mantle layering across central South America. *Journal of Geophysical Research* 108, B11, 2510.
- Lucassen, F., Escayola, M., Franz, G., Romer, R.L. and Koch, K, 2002, Isotopic composition of late Mesozoic basic and ultrabasic rocks from Andes (23-32° S) implications for the Andean mantle. *Contributions to Mineralogy and Petrology* 143, 336-349.
- Lustrino, M. 2005. How the delamination and detachment of lower crust can influence basaltic magmatism, Earth-Science Review 72, 21-38.
- Mantovani, M.S.M., Quintas, M.C.L., Shukowsky, W. and Brito Neves, B.B., 2005, Delimitation of the Paranapanema Proterozoic block: a geophysical contribution. *Episodes* 28, 18-22.
- Marques, L.S., Ulbrich, M.N.C., Ruberti, E. and Tassinari, C.G., 1999, Petrology, geochemistry and Sr-Nd isotopes of the Trindade and Martin Vaz volcanic rocks (Southern Atlantic Ocean). *Journal of Volcanology and Geothermal Research* 93, 191-216.
- Marzoli, A., Melluso, L., Morra, V., Renne, P.R., Sgrosso, I., D'Antonio, M., Duarte Morais, L., Morais, E.A.A. and Ricci, G., 1999, Geochronology and petrology of Cretaceous basaltic magmatism in the Kwanza basin (western Angola), and relationships with the Paraná-Etendeka continental flood basalt province. *Journal of Geodynamics* 28, 341-356.
- Maury, R., Defant, C. and Joron, M.J., 1992, Metasomatism of the sub-arc mantle inferred from trace elements in Philippine xenoliths. *Nature* 360, 661.
- McKenzie, D.P. and O'Nions, M.J. 1995, The source regions of ocean island basalts. *Journal of Petrology* 36, 133-159.
- Meen, J.K., Ayers, J.C. and Fregeau, E.J., 1989, A model of mantle metasomatism by carbonated alkaline melts: trace element and isotopic compositions of mantle source regions of carbonatite and other continental igneous rocks, in: Bell, K. ed. *Carbonatites, genesis and evolution*. Unwin Hyman, London, pp. 464-499.
- Meyer, H.O.A., Blaine, L.G., Svisero, D. P. and Craig, B.S., 1994, Alkaline intrusions in western Minas Gerais, Brazil. *Proceedings of the Fifth International Kimberlite Conference*, pp. 140-155.
- Milner, S.C., Duncan, A.R., Whittingham, A.M. and Ewart, A., 1995, Trans-Atlantic correlation of eruptive sequences and individual silicic volcanics units within the Paraná-Etendeka igneous province. *Journal of Volcanological and Geothermal Research* 69, 137-1567.
- Milner, S.C. and LeRoex, A.P., 1996, Isotope characteristics of the Okenyenya igneous complex, northwestern Namibia: constraints on the composition of the early Tristan plume and the origin of the EM 1 mantle component. *Earth and Planetary Science Letters* 141, 277-291.

- Molina, E.C. and Ussami, N., 1999, The geoid in southern Brazil and adjacent regions: new constraints on density distribution and thermal state of lithosphere. *Journal of Geodynamics* 28, 357-374.
- Nürberg, D. and Müller, R.D., 1991, The tectonic evolution of South Atlantic from Late Jurassic to present. *Tectonophysics* 191, 27-43.
- Palmieri, J.H. and Arribas, A., 1975, El complejo alcalino-potássico de Sapucai (Paraguay Oriental). *Congr. Ibero-Americano de Geol. Econ.*, Buenos Aires 2, 267-300.
- Peate, D.W., Hawkesworth, C.J., Mantovani, M.S.M., Rogers, N.W. and Turner S.P., 1999, Petrogenesis and stratigraphy of the high Ti/Y Urubici magma type in the Paraná flood basalt Province and implications for the nature of "Dupal"-type mantle in the South Atlantic Region. *Journal of Petrology* 40, 451-473.
- Piccirillo, E.M., Bellieni, G., Cavazzini, G., Comin-Chiaramonti, P., Petrini, R., Melfi, A.J., Pinese, J.P.P., Zantedeschi, P. and De Min, A., 1990, Lower Cretaceous dyke swarms from the Ponta Grossa Arch. Petrology, Sm-Nd isotopes and genetic relationships with the Paraná flood volcanics. *Chemical Geology* 89, 19-48.
- Piccirillo, E.M. and Melfi, A.J., eds. 1988, *The Mesozoic flood volcanism from the Paraná basin (Brazil)*. *Petrogenetic and geophysical aspects*, Iag-Usp, São Paulo, Brazil, 600 pp.
- Prezzi, C. B. and Alonso R.N., 2002, New paleomagnetic data from the northern Argentina Puna: Central Andes rotation pattern reanalyzed. *Journal of Geophysical Research* 107, B2, 2041 EPM 1-18.
- Randall, D.R., 1998, A New Jurassic-Recent apparent polar wander path for South America and a review of central Andean tectonic models. *Tectonophysics* 299, 49-74.
- Raposo, M.I.B., Ernesto, M. and Renne, P.R., 1998, Paleomagnetism and dating of the Early Cretaceous Florianópolis dike swarm (Santa Catarina Island), Southern Brazil. *Physics of the Earth and Planetary Interiors* 108, 275-290.
- Renne, P.R., Ernesto, M., Pacca, I.G., Coe, R.S., Glen, J.M., Prévot, M. and Perrin, M., 1992, The age of Paraná flood volcanism, rifting of Gondwanaland, and Jurassic-Cretaceous boundary. *Science* 258, 975-979.
- Renne, P.R., Mertz, D.F., Teixeira, W, Ens, H. and Richards, M., 1993, Geochronologic constraints on magmatic and tectonic evolution of the Paraná Province. *American Geophysical Union Abstract, EOS* 74, 553.
- Renne, P.R., Deckart, K., Ernesto, M., Féraud, G. and Piccirillo, E.M., 1996, Age of the Ponta Grossa dike swarm (Brazil), and implications to Paraná flood volcanism. *Earth and Planetary Science Letters* 144, 199-211.
- Renne, P.R., Swisher, C.C., Deino, A.L., Karner, D.B., Owens, T. and DePaolo, D.J., 1998, Intercalibration of standards, absolute ages and uncertainties in ⁴⁰Ar/³⁹Ar dating. *Chemical Geology, Isotope Geocience Section* 145, 117-152.
- Riccomini, V., Velázquez, V.F. and Gomes, C.B., 2001, Cenozoic lithospheric faulting in the Asunción Rift, Eastern Paraguay. *Journal of South American Earth Sciences* 14, 625-630.
- Riccomini, V., Velázquez, V.F. and Gomes, C.B., 2005, Tectonic controls of the Mesozoic and Cenozoic alkaline magmatism in central-southeastern Brazilian platform, in Comin-Chiaramonti P. and Gomes, C.B. eds. *Mesozoic to Cenozoic Alkaline Magmatism in the Brazilian Platform*, Edusp-Fapesp, São Paulo, Brazil, 31-56.
- Richardson, S.H., Erlank, A.J., Duncan, A.R. and Reid, D.L., 1982, Correlated Nd, Sr and Pb isotope variations in Walvis Ridge basalts and implications for the evolution of their mantle source. *Earth and Planetary Letters* 59, 327-342.
- Rollinson, H., 1993, *Using geochemical data*. Longman Scientific and Technical, Essex, U.K., 352 pp.

- Ruberti, E., Castorina, F., Censi, P., Comin-Chiaramonti, P., Gomes, C.B., Antonini P. and Andrade, F.R.D., 2002, The geochemistry of the Barra do Itapirapuã carbonatite (Ponta Grossa Arch, Brazil): a multiple stockwork. *Journal of South America Earth Sciences* 15, 215-228.
- Ruberti, E., Gomes, C.B. and Comin-Chiaramonti, P., 2005a, The alkaline magmatism from the Ponta Grossa Arch, in Comin-Chiaramonti P. and Gomes, C.B. eds. *Mesozoic to Cenozoic Alkaline Magmatism in the Brazilian Platform*, Edusp-Fapesp, São Paulo, Brazil, 473-522.
- Ruberti, E., Gomes, C.B., Tassinari, P., Antonini, P. and Comin-Chiaramonti, P. (2005b). The Early Cretaceous Valle Chico complex (Mariscala, SE Uruguay), in Comin-Chiaramonti P. and Gomes, C.B. eds. *Mesozoic to Cenozoic Alkaline Magmatism in the Brazilian Platform*, Edusp-Fapesp, São Paulo, Brazil, 591-628.
- Siebel, W., Becchio, R., Volker, F., Hansen, M.A.F., Viramonte, J., Trumbull, R.B., Haase, G. and Zimmer, M., 2000, Trindade and Martin Vaz islands, South Atlantic: isotopic (Sr, Nd, Pb) and trace element constraints on plume related magmatism. *Journal of South American Earth Sciences* 13, 79-103.
- Smith A.D. and Lewis, C., 1999, The planet beyond the plume hypotesis. *Earth-Science Reviews* 48, 135-182.
- Smithies, R.H. and Marsh, J.S., 1998, The Marinkas Quellen carbonatite complex, southern Namibia; carbonatite magmatism with an uncontaminated depleted mantle signature in a continental setting. *Chemical Geology* 148, 201-212.
- Sonoki, I.K. and Garda, G.M., 1988, Idades K/Ar de rochas alcalinas do Brasil Meridional e Paraguai Oriental: compilação e adaptação às novas constantes de decaimento. *Boletim IG-USP*, *Série Cientifica* 19, 63-87.
- Stefanick, M. and Jurdy, D.M., 1984, The distribution of hot spots. *Journal of Geophysical Researches* 98, 9919-9925.
- Steiger, R.H. and Jäger, E., 1977, Subcommision on geochronology: convention on the use of decay constants in geo- and cosmochronology. *Earth and Planetary Science Letters* 36, 359-362.
- Stewart, K., Turner, S., Kelley, S., Hawkeswoth, C., Kirstein, L. and Mantovani, M., 1996, 3-D, 40Ar-39Ar geochronology in the Paraná continental flood basalt. *Earth and Planetary Science Letters* 143, 95-109.
- Sracke, A., Hofmann, A.W. and Hart, SR., 2005, FOZO, HIMU, and rest of the mantle zoo. *Geochemistry Geophysics Geosystem* 6, 1-20.
- Sun, S.S. and McDonough, W.F., 1989, Chemical and isotopic systematics of oceanic basalts, in: Saunders, D. and Norry, M.J. eds. *Magmatism in the Ocean Basins. Geological Society of London Special Publication* 42, London UK, pp.313-345.
- Tatsumi, Y., 2000, Continental crust formation by crustal delamination in subduction zones and complementary accumulation of the enriched mantle I component in the mantle. *Geochemistry Geophysics and Geosystem* 1, 2000GC000094, 17 pp.
- Thompson, R.N., Gibson, S.A., Mitchell, J.G., Dickin, A.P., Leonardos, O.H., Brod, J.A. and Greenwood, J.C., 1998, Migrating Cretaceous-Eocene magmatism in the Serra do Mar alkaline Province, SE Brazil: melts from the deflected Trindade mantle plume? *Journal of Petrology* 39, 1493-1526.
- Thybo, H., 2006, The heterogeneous upper mantle velocity zone, *Tectonophysics* 416, 53-79.
- Toyoda, K., Horiuchi, H. and Tokonami, M., 1995, Dupal anomaly of the Brazilian carbonatites: geochemical correlations with hotspots in the South Atlantic and implications for the mantle source. *Earth and Planetary Science Letters* 126, 315-331.

- Trompette, R., 1994, Geology of western Gondwana (2000-500 Ma) Pan African-Brasiliano: aggregation of South America and Africa. A.A. Balkema, Rotterdam, The Neatherlands, pp 350.
- Turner, S., Regelous, M., Kelley, S., Hawkeswoth, C. and Mantovani, M., 1994, Magmatism and continental brak-up in the South Atlantic: high precision ⁴⁰Ar-³⁹Ar geochronology. *Earth and Planetary Science Letters* 121, 333-348.
- Unrug, R., 1996, The Assembly of Gondwanaland. *Episodes* 19, 11-20.
- Unternehr, P., Curie, D., Olivet, J.L., Goslin, J. and Beuzart, P., 1988, South Atlantic fits and intraplate boundaries in Africa and South America. *Tectonophysics* 155, 169-179.
- Ussami, N., Shiraiwa, S. and Dominguez, J.M.L., 1999, Basement reactivation in a sub-Andean foreland flexural bulge: the Pantanal wetland, SW Brazil. *Tectonics* 18, 25-39.
- VanDecar, J.C., James, D. and Assumpção, M., 1995, Seismic evidence for a fossil mantle plume beneath South America and implications for driving forces. *Nature* 378, 25-31.
- Van der Hilst, R.D., Widiyantoro, S. and Engdahal, E.R., 1997, Evidence for deep mantle circulation from global tomography. *Nature* 386, 578-584.
- Vasconcelos, P.M., Onoe, A.T., Kawashita, K., Soares, A.J. and Teixeira, W., 2002, ⁴⁰Ar/³⁹Ar geochronology at the Instituto de Geociências, USP: instrumentation, analytical procedures an calibration. *Anais da Academía Brasileira de Ciências* 74, 297-342.
- Velázquez V.F., Comin-Chiaramonti P., Cundari A., Gomes C.B. and Riccomini C., 2006, Cretaceous Na-alkaline magmatism from Misiones province (Paraguay): relationships with the Paleogene Na-alkaline analogue from Asunción and geodynamic significance. *Journal of Geology* 114, 593-614.
- Velázquez, V.F., Gomes, C.B., Capaldi, G., Comin-Chiaramonti, P., Ernesto, M., Kawashita, K. Petrini, R. and Piccirillo, E.M., 1992, Magmatismo alcalino Mesozóico na porção centro-oriental do Paraguai: aspectos geocronológicos. *Geochimica Brasiliensis* 6, 23-35.
- Velázquez, V.F., Gomes, C.B., Teixeira, W. and Comin-Chiaramonti, P., 1996, Contribution to the geochronology of the Permo-Triassic alkaline magmatism from the Alto Paraguay Province. *Revista.Brasileira de Geociências* 26, 103-108.
- Walter A.V., Flicoteaux, R., Parron, C., Loubet, M. and Nahon, D., 1995, Rare-earth elements and isotopes (Sr, Nd, O, C) in minerals from the Juquiá carbonatite (Brazil): tracers of a multistage evolution. *Chemical Geology* 120, 27-44.
- Wiens, F., 1986, Zur lithosgraphischen, petrographischen und structurellen Entwick-lung des Rio Apa-Hochlandes, Nordost Paraguay. Claustal Geowissenschsften Dissertation, PhD thesis, 280 pp.
- Zhang, Y-S and Tanimoto, T., 1993, High-resolution global upper mantle structure and plate tectonics. *Journal of Geophysical Research* 98, 9793-9823.
- Zindler, A. and Hart, S.R., 1986, Chemical geodynamics. *Annual Review of Earth and Planetary Sciences* 14, 493-571.

APPENDIX. Selected analyses of the main "primitive" alkaline rock-types from Eastern Paraguay (after Comin-Chiaramonti *et al.*, 1999 and Comin-Chiaramonti and Gomes, 1995, 2005). (La/Ta)N: normalized ratios to the primitive mantle of Sun and Mc Donough (1989). TDM are calculated assuming the following values for the depleted mantle: 143 Nd/ 144 Nd = 0.513151 and Sm/Nd = 0.2188 (Faure, 1986). $f_{\rm Sm/Nd} = [(^{147}$ Sm/ 144 Nd)Sample - $(^{147}$ Sm/ 144 Nd)CHUR]/ $(^{147}$ Sm/ 144 Nd)CHUR (DePaolo, 1988).

	ALTO PARAGUAY	VALLE- A	AMAMBAY	VALLE- MÍ	VALLE- MÍ	CENTRAL REGION	CENTRAL K-ASU	CENTRAL K-ASU	MISIONES	ASUNCION
Sample	RP-232	VM-3	SA-94	ST-1	VM-2	3006	77-PS245	D159-PS9	01A	3209
Rock-type	Na- Nepheline syenite	K- Basanite	K-Tephrite	L-Ti Tholeiitic basalt	H-Ti Tholeiitic basalt	L-Ti Tholeiitic basalt	K B-P Ijolite	K AB-T Trachybasalt	Na- Ankaramite	Na- Mela- nephelinite
${ m SiO}_2$ wt%	54.15	43.38	46.01	48.23	51.49	49.00	44.11	49.43	40.47	42.51
TiO ₂	1.62	1.87	1.73	1.44	2.42	1.43	2.01	1.65	3.44	
Al ₂ O ₃	15.70	11.20	13.25	16.20	15.36	14.41	12.82	14.36	12.51	13.41
FeO _{tot} MnO	8.35 0.43	10.17 0.20	8.31 0.12	12.33 0.17	12.22 0.20	12.28 0.16	9.16 0.19		11.64 0.19	10.10 0.20
MgO	2.75	12.08	5.70	7.51	4.13	7.12	9.53		10.06	9.54
CaO	3.96	15.66	8.46	8.59	6.80	10.92	10.32		11.27	10.45
Na ₂ O	6.42	1.38	2.92	2.52	3.04	2.19	3.34		4.03	5.80
K ₂ O	4.35	1.61	6.36	0.74	1.24	0.33	5.41	5.72	1.82	1.46
P ₂ O ₅ LOI	1.13 0.38	0.54 1.95	0.59 6.04	0.20 1.58	0.37 2.48	0.14 1.53	0.75 1.23	0.34 1.07	0.71 1.82	1.18 2.19
Sum	99.24	99.94	99.49	99.51	99.75	99.49	98.87	98.55	97.96	98.89
Cr ppm Ni	5 12	317 91	110 32	251 119	28 17	349 114	288 109	376 81	301 126	648 273
Rb	93	41	121	29.1	39	13.8	114	119	77.4	59
Ba	859	973	2465	301	463	160	1958	1334	953	980
Th U	8.6 3.0	19.0 4.2	16.0 4.1	2.16 0.95	6.5 1.5	1.00 0.20	6.6 1.7	32.2 7.4	5.80 1.00	11.0 2.4
Та	11.6	4.5	3.7	0.55	1.1	0.25	3.1	1.1	4.10	8.1
Nb Sr	241 384	47.6 1151	48.6 2916	4.02 376	16 395	1.82 163	41 1624	37 1163	72 1001	141 1013
Hf	13.9	4.7	2910 9.6	2.80	6.9	1.82	1024	1103	6.10	5.5
Zr Y	835 71	203 23	415 31	109 31	240 52	73 27	279 19	268 19	267 23	234 33
La	136.00	156.6	162.6	12	23.1	5.50	108	81	63.21	119
Ce Pr	273.01 28.50	309.2	268.7	39	53.1	15.01	204 23.8	119 13.0	117.98	186
Nd	99.21	148.7	137.2	20	28.3	12.2	90.2	49.1	57.84	63.70
Sm Eu	19.32 2.40	23.8 6.30	14.7 3.88	3.54 1.21	6.8 2.52	3.1 1.05	13.8 3.67	9.81 2.59	10.62 3.04	11.23 2.15
Gd	18.40	21.71	5.00	1.21	8.26	1.05	9.09		5.87	5.16
Tb	2.71	3.02	1.05	0.67	1.36	0.66	1.11	0.65	1.00	0.75
Dy Ho	17.19 2.12	7.60 1.12	0.50		7.95 1.44		4.70 1.09	3.40 0.64	5.70	4.21
Er	6.42	3.23	1.41		4.31		1.77	1.70	2.99	2.75
Tm	1.10	0.36	1.20	2.11	0.66	2.10	0.24		1.07	1.70
Yb Lu	5.80 0.80	3.20 0.61	1.30 0.21	2.11 0.39	4.48 0.63	2.10 0.27	1.36 0.24		1.87 0.27	1.79 0.27
(La/Ta) _N	0.70	2.08	2.16	1.30	1.25	1.31	2.02	4.39	0.92	0.88
Age (Ma) Initial ratios	241	139	139	133	133	133	126	126	118	60
87 _{Sr/} 86 _{Sr} 143 _{Nd/} 144 _{No}	0.703749 0.512390	0.706618 0.511868	0.707341 0.511635	0.705862 0.512420	0.705710 0.512341	0.705157 0.512266	0.707342 0.511844	0.707249 0.511650	0.704157 0.512411	0.703596 0.512717
Nd/ No 206 _{Pb} /204 _{Pb}	1	19.968	17.033	17.432	17.752	18.300	17.624	17.040	18.197	18.935
207 _{Pb} /204 _{Pb}		15.641	15.506	15.511	15.546	15.618	15.620	15.439	15.682	15.677
208 _{Pb} /204 _{Pb}		38.589	37.465	38.103	38.145	38.315	37.915	37.156	37.936	38.432
$T^{DM}(Nd)$	867	1490	1440	870	1415	1751	1578	2323	925	533
f _{Sm/Nd}	-0.40	-0.51	-0.67	-0.46	-0.26	-0.22	-0.53	-0.39	-0.44	-0.46
μ	14.02	15.03	13.21	23.48	9.31	6.83	12.24	11.91	12.73	12.60
κ	3.34	3.50	1.51	2.35	4.87	5.17	4.01	6.76	5.56	5.62
Fe ₂ O ₃ /FeO	0.5	66 0.47	0.22	0.17	0.22	0.22	0.33	0.33	0.23	0.69
Mg#	0.5	0.72	0.59	0.56	0.42	0.55	0.71	0.68	0.66	0.69